INITIAL STUDY Environmental Checklist and Evaluation for the County of Santa Clara

File Number:	ALUC22-03	Date: February 6, 2024			
Project Type:	SJC ALUCP and AIA Amendment	APN(s): Multiple			
Project Location / Address:	San José International Airport including parcels within its Airport Influence Area	GP Designation: Multiple			
Owner's Name:	N/A	Zoning: Multiple			
Applicant's	Santa Clara County Airport Land Use	Urban Service Area: San José, Santa			
Name:	Commission (ALUC)	Clara			
Project Description	1				

The Santa Clara County Airport Land Use Commission (ALUC) serves as a policy-making body for lands around Norman Y. Mineta San José International Airport (SJC) through the adoption of an Airport Land Use Compatibility Plan (ALUCP), formerly known as a Comprehensive Land Use Plan (CLUP), to guide orderly development of the area surrounding SJC. The ALUC makes land use consistency determinations regarding the proposed adoption or amendment of certain types of land use policies or regulations that affect property within the Airport Influence Area (AIA) designated in the ALUCP. The ALUC functions to implement State law (Public Utilities Code Section 21670 et seq.) to protect the public health, safety, and welfare and minimize the public's exposure to excessive noise and safety hazards within the AIA. The AIA serves as the boundary within which the City of San José or the City of Santa Clara must refer General Plan Amendments, Specific Plans, Zoning Ordinance revisions and building regulation changes to the ALUC. The ALUC renders decisions of either consistency or inconsistency with the adopted SJC ALUCP. If the ALUC determines the proposed adoption or amendment is inconsistent with ALUCP policies, the referring agency may only proceed if the proposal is amended to be consistent with the ALUCP, or, if the governing body of the affected City overrules the ALUC's determination by a 2/3 vote of the entire legislative body. If an overrule is considered, at least 45 days prior to the decision to overrule the ALUC, the local agency shall provide the ALUC and the California Department of Transportation Division of Aeronautics (Division) a copy of the proposed overrule decision and accompanying findings. The ALUC and the Division may provide comments to the local agency's governing body within 30 days of receiving the proposed decision and findings. While the ALUC and Division comments are advisory, they must be included in the public record of any decision to overrule the ALUC.

This initial study involves reviewing an amendment to the SJC ALUCP that (i) modifies the boundaries of the AIA, (ii) amends the ALUCP text and maps related to the AIA, and (iii) makes other minor amendments to the ALUCP (collectively, the "Project"). The Project reflects the updated SJC 2020 Airport Master Plan ("Airport Master Plan") and encompasses lands most affected by noise and safety impacts from SJC. This will ensure that the proposed adoption or amendment of land use policies and regulations affecting these lands will be reviewed by the ALUC for consistency with the SJC ALUCP, thereby minimizing public exposure to noise and safety hazards. This action will be undertaken pursuant to the ALUC's authority under Public Utilities Code § 21675. The amendment will affect parcels within the cities of San José and Santa Clara.

The Airport Master Plan forecasts SJC operation levels through 2037. The proposed AIA is based on data prepared and analyzed for the *Norman Y. Mineta San José International Airport Noise Assessment for the Master Plan Environmental Impact Report* by *BridgeNet International* ("Airport Master Plan EIR"), identifying the 65 dB Community Noise Equivalent Level (CNEL) contours and the Safety Zones in that EIR with a 50% increase in operation levels (the "65 dB + 50 percent CNEL contour). The entire proposed AIA is shown on Figure 1, below. Specific sections of the AIA are shown in more detail on Figures7a through 7d and 8a through 8c, below. This methodology was chosen by the ALUC after evaluating various options and conducting numerous public meetings and discussions. The 65 dB + 50 percent CNEL contour also includes all properties within the Safety Zones identified for SJC.

The SJC AIA update is intended to encompass all areas subject to potential significant noise and safety hazards from SJC during at least the next 20 years (i.e., through 2044). The proposed AIA boundary relies on easily identifiable features, including street arterials, rail lines, and waterways. (See Table 1, below.) No lands proposed to be added to the AIA are located within any of SJC's Safety Zones. Therefore, any potential development restrictions on the parcels being added to the AIA would be limited to building heights and noise-related restrictions and mitigations.

	Other agencies sent a copy of this document:									
	City of San José, City of Santa Clara, California Department of Transportation (Caltrans) Division of Aeronautics									
	The environmental factors checked below would be potentially affected by this project, involving at least one impact that is a "Potentially Significant Impact" as indicated by the checklist on the following pages.									
	VIRONMENTAL FACTORS	-		22						
The	e proposed project could potentia	ally 1	result in one or more environmental	effe	cts in the following areas:					
	Aesthetics		Agriculture / Forest Resources	\boxtimes	Air Quality					
	Biological Resource		Cultural Resources		Energy					
	Geology/Soils		Greenhouse Gas Emissions		Hazards & Hazardous Materials					
	Hydrology / Water Quality	\bowtie	Land Use / Planning		Mineral Resources					
\square	Noise	\boxtimes	Population / Housing		Public Services					
	Recreation		Transportation		Tribal Cultural Resources					
	Utilities / Service Systems		Wildfire		Mandatory Findings of Significance					

DETERMINATION: (To be completed by the Lead Agency)

On the basis of this initial evaluation:

I find that the proposed project COULD NOT have a significant effect on the environment, and a **NEGATIVE DECLARATION** will be prepared.

I find that although the proposed project could have a significant effect on the environment, there will not be a significant effect in this case because revisions in the project have been made by or agreed to by the project proponent. A **MITIGATED NEGATIVE DECLARATION** will be prepared.

☐ I find that although the proposed project could have a significant effect on the environment, because all potentially significant effects (a) have been analyzed adequately in an earlier EIR or NEGATIVE DECLARATION pursuant to applicable standards, and (b) have been avoided or mitigated pursuant to that earlier EIR or NEGATIVE DECLARATION, including revisions or mitigation measures that are imposed upon the proposed project, nothing further is required.

I find that the proposed project MAY have a significant effect on the environment, and an ENVIRONMENTAL IMPACT REPORT is required.

☐ I find that the proposed project MAY have a "potentially significant impact" or "potentially significant unless mitigated" impact on the environment, but at least one effect 1) has been adequately analyzed in an earlier document pursuant to applicable legal standards, and 2) has been addressed by mitigation measures based on the earlier analysis as described on the attached sheets. An ENVIRONMENTAL IMPACT REPORT is required, but it must analyze only the effects that remain to be addressed.

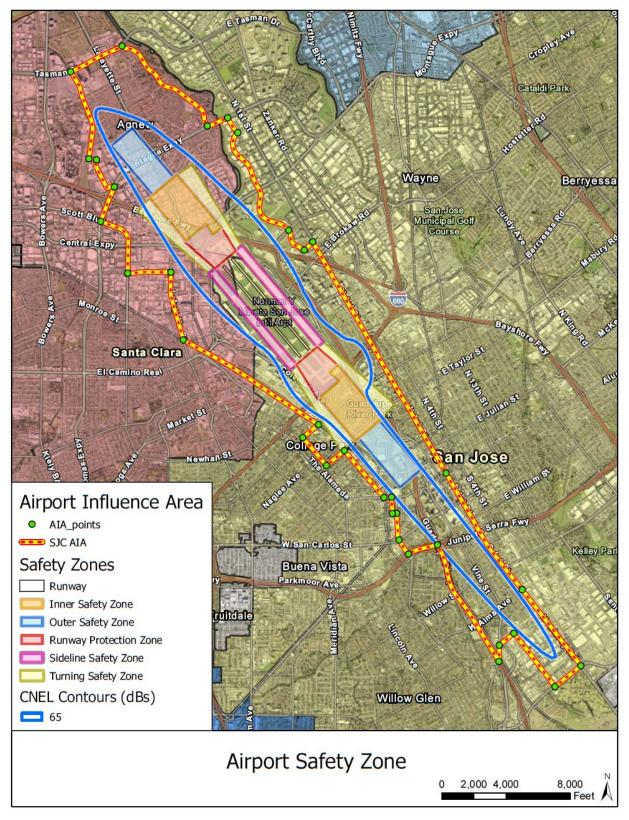
Signature:

<u>January 4, 2024</u> Date

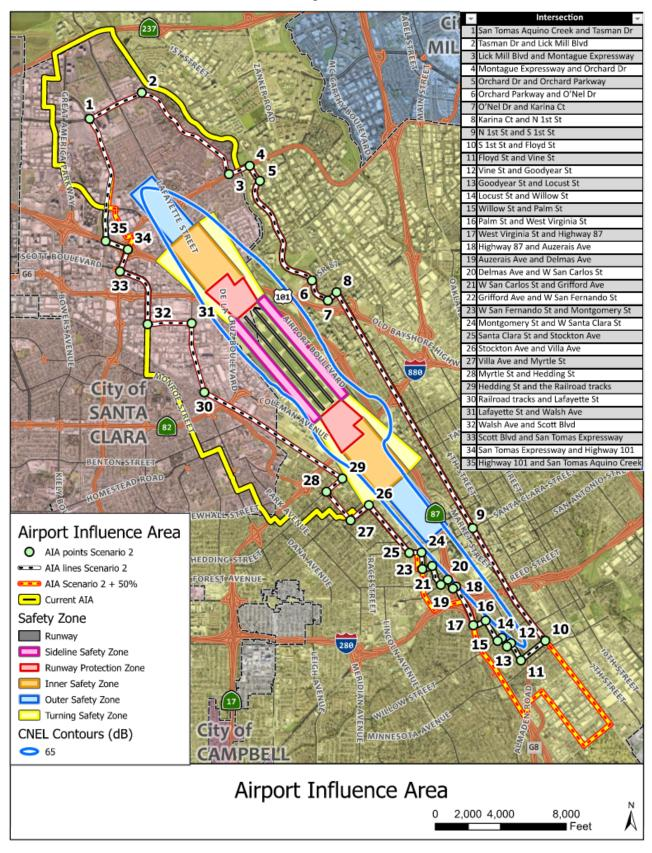
Printed Name: Carl Hilbrants, Senior Planner

For: Department of Planning and Development, Santa Clara County

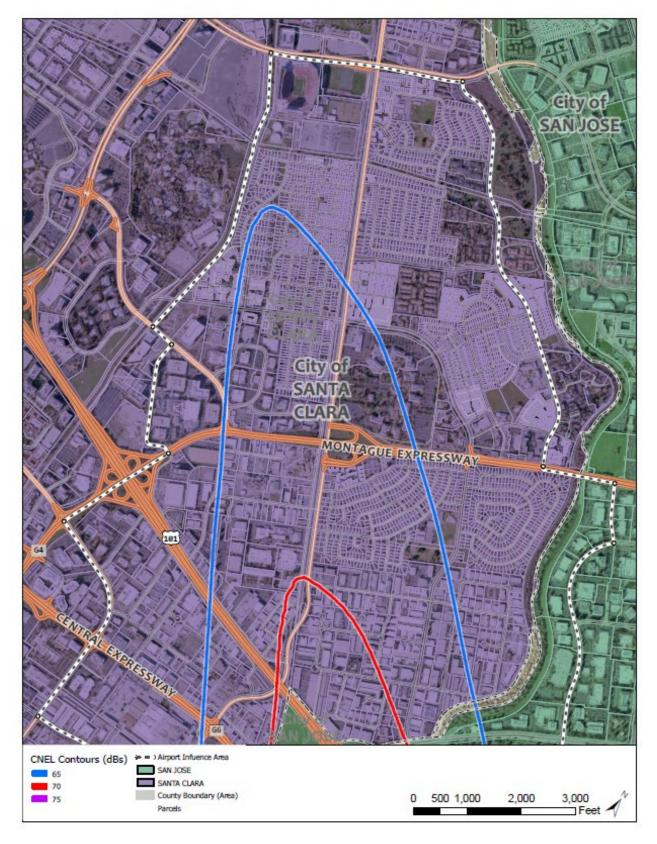
San Jose International Airport Proposed Airport Influence Area (AIA) Figure 1



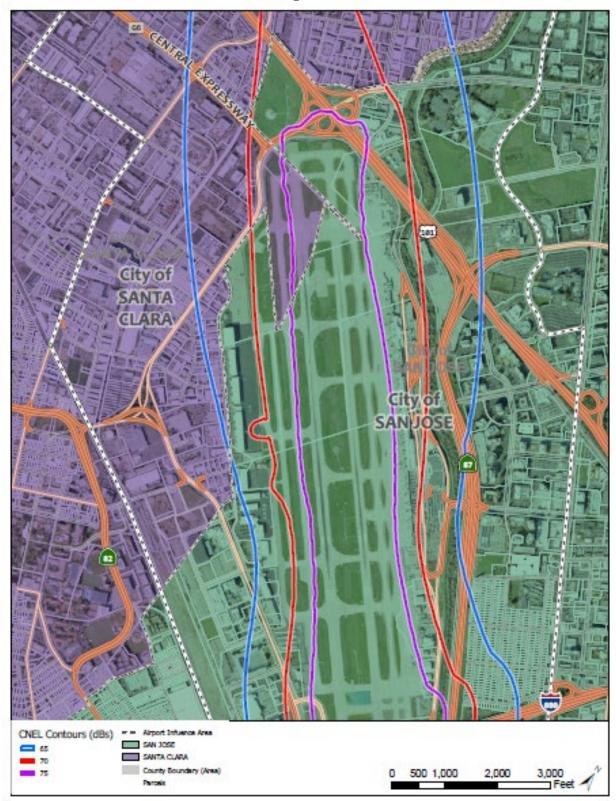
San Jose International Airport Street-by-Street Perimeter w/ Intersections Figure 2



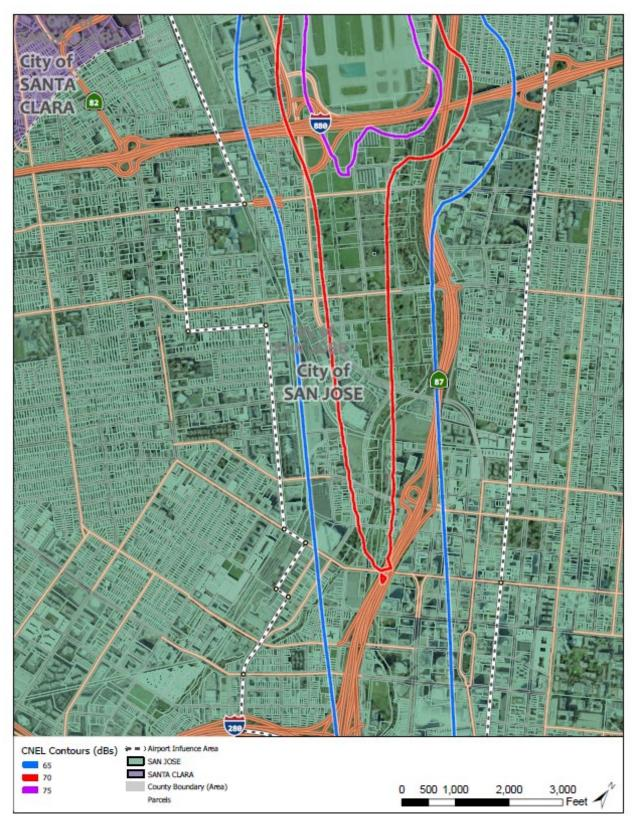
San Jose International Airport CNEL Contours and Proposed AIA North Section Figure 3



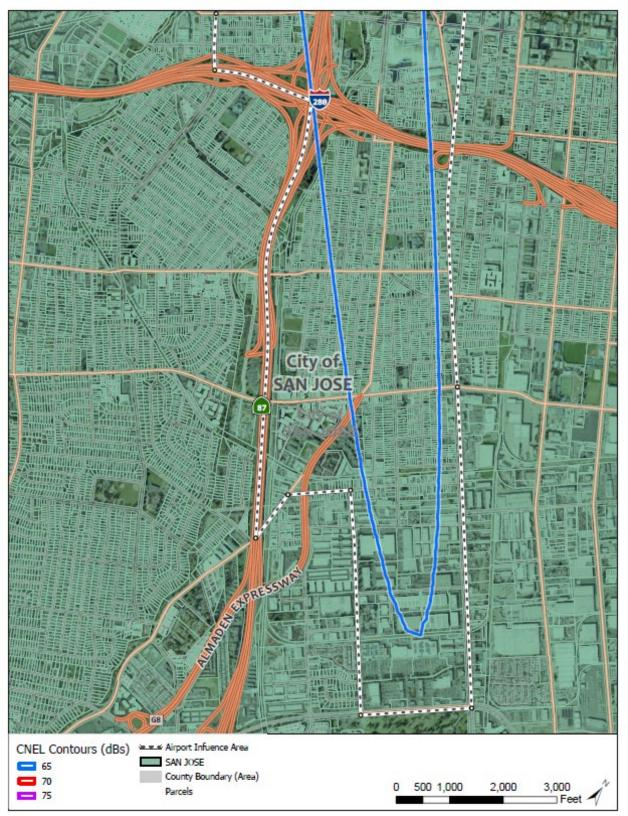
San Jose International Airport CNEL Contours and Proposed AIA North Middle Section Figure 4



San Jose International Airport CNEL Contours and Proposed AIA South Middle Section Figure 5



San Jose International Airport CNEL Contours and Proposed AIA South Section Figure 6



ENVIRONMENTAL CHECKLIST AND DISCUSSION OF IMPACTS

Α.	AESTHETICS					
			11	МРАСТ		
	cept as provided in Public Resources Code tion 21099, would the project:	<u>Potentially</u> <u>Significant</u> <u>Impact</u>	<u>Less Than</u> <u>Significant</u> <u>with</u> <u>Mitigation</u> Incorporated	<u>Less Than</u> <u>Significant</u> <u>Impact</u>	<u>No Impact</u>	Source
a)	Have a substantial adverse effect on a scenic vista?				\boxtimes	2,3,4, 6,17f
b)	Substantially damage scenic resources, including, but not limited to, trees, rock outcroppings, and historic buildings, along a designated scenic highway?					3, 6,7 17f
c)	In non-urbanized areas, substantially degrade the existing visual character or quality of public views of the site and its surroundings? (Public views are those that are experienced from publicly accessible vantage point.) If the project is in an urbanized area, would the project conflict with applicable zoning and other regulations governing scenic quality?					2,3
d)	Create a new source of substantial light or glare which would adversely affect day or nighttime views in the area?				\boxtimes	3,4

SETTING: Aesthetics will not be affected by the proposed AIA boundary as the boundary itself has no bearing on the type or design of any structure.

DISCUSSION: There are no anticipated potential adverse impacts to aesthetic resources due to this project. The proposed AIA would have no direct effect upon any parcel as the AIA boundary has no physical / visual component and is simply a line of demarcation on a map where modification of the land use policies or building regulations applicable to a parcel within the AIA must be reviewed by the ALUC for compatibility with the SJC ALUCP policies. The SJC ALUCP addresses height, noise and safety standards but would not adversely affect aesthetic aspects of a project. Therefore, the approval of the proposed AIA boundary would not have any adverse significant impacts on aesthetic resources.

B. AGRICULTURE / FOREST RESOURCES

In determining whether impacts to agricultural resources are significant environmental effects, lead agencies may refer to the California Agricultural Land Evaluation and Site Assessment Model (1997) prepared by the California Dept. of Conservation as an optional model to use in assessing impacts on agriculture and farmland. In determining whether impacts to forest resources, including timberland, are significant environmental effects, lead agencies may refer to information compiled by the California Department of Forestry and Fire Protection regarding the state's inventory of forest land, including the Forest and Range Assessment Project and the Forest Legacy Assessment Project; and forest carbon measurement methodology provided in Forest Protocols adopted by the California Air Resources Board.

			MPACT		
WOULD THE PROJECT:	Potentially Significant Impact	<u>Less Than</u> <u>Significant</u> <u>with</u> <u>Mitigation</u> <u>Incorporated</u>	Less Than Significant Impact	<u>No</u> Impact	Source
 Convert Prime Farmland, Unique Farmland, or Farmland of Statewide Importance (Farmland), as shown on the maps prepared pursuant to the Farmland Mapping and Monitoring Program of the California Natural Resources Agency, to non- agricultural use? 					3,23,24,26
b) Conflict with existing zoning for agricultural use?				\boxtimes	9,21a
c) Conflict with an existing Williamson Act Contract or the County's Williamson Act Ordinance (Section C13 of County Ordinance Code)?				\boxtimes	
 d) Conflict with existing zoning for, or cause rezoning of, forest land (as defined in Public Resources Code section 12220(g)), timberland (as defined by Public Resources Code section 4526), or timberland zoned Timberland Production (as defined by Government Code section 51104(g))? 					1, 28
 e) Result in the loss of forest land or conversion of forest land to non-forest use? 					32
 f) Involve other changes in the existing environment which, due to their location or nature, could result in conversion of Farmland, to non-agricultural use or conversion of forest land to non-forest use? 					

SETTING: Agriculturally zoned parcels do not exist within the existing or proposed SJC AIA.

DISCUSSION: SJC is located in close proximity to both downtown Santa Clara and downtown San José in a densely populated urban area. This area has little or no agricultural potential, specifically not within the proposed SJC AIA. Therefore, approval of the project will not have any potential adverse impacts on agricultural resources. Moreover, although there is no land designated for agriculture, the use of land within the proposed SJC AIA for agricultural purposes is not inconsistent with the SJC ALUCP.

C. AIR QUALITY

Where available, the significance criteria established by the applicable air quality management district or air pollution control district may be relied upon to make the following determinations.

			1	МРАСТ		
wo	OULD THE PROJECT:	<u>Potentially</u> <u>Significant</u> Impact	<u>Less Than</u> <u>Significant</u> <u>with</u> <u>Mitigation</u> Incorporated	Less Than Significant Impact	<u>No</u> Impact	Source
a)	Conflict with or obstruct implementation of the applicable air quality plan?				\square	5,29, 30
b)	Result in a cumulatively considerable net increase of any criteria pollutant for which the project region is non-attainment under an applicable federal or state ambient air quality standard?					5,29, 30
c)	Expose sensitive receptors to substantial pollutant concentrations?					5,29, 30
d)	Result in other emissions (such as those leading to odors) adversely affecting a substantial number of people?				\boxtimes	5, 29, 30

SETTING: Air quality has improved in the Santa Clara Valley appreciably since stringent air quality standards were initially mandated by the Clean Air Act of 1970. Current Environmental Protection Agency (EPA) analysis designates Santa Clara County as being in "marginal nonattainment" for ground-level ozone. With eight-hour average concentrations of 73 parts per billion (ppb), Santa Clara County exceeds the federal National Ambient Air Quality Standard (NAAQS) of 70 ppb². Santa Clara County is also in federal nonattainment for 24-hour PM2.5, with a daily average value over three consecutive years of 48 micrograms per cubic meter (μ g/m³), exceeding the NAAQS of 35 μ g/m³. However, Santa Clara County PM2.5 is currently rated as "good" for annual average concentrations of less than 12 μ g/m³.

DISCUSSION: The proposed Project will not result in the introduction of new long-term pollution sources. Additionally, the Project will not intensify any of the pollutants noted in the previous paragraph. The proposed AIA revision would not have any potentially significant effect on the amount or type of construction that would occur in the area that could affect air pollution levels. As discussed in the Population and Housing (N) section of this document, the adoption of the proposed Project will not result in a substantial displacement of development that could result in secondary air quality impacts (e.g., traffic emissions). It is anticipated that quieter and more fuel-efficient airplanes will have widespread use by the year 2037, which will improve air quality in the affected area.

D.	BIOLOGICAL RESOURCES					
				IMPACT		
wc	OULD THE PROJECT:	Potentially Significant Impact	<u>Less Than</u> <u>Significant</u> <u>with</u> <u>Mitigation</u> Incorporated	<u>Less Than</u> <u>Significant</u> <u>Impact</u>	<u>No</u> Impact	Source
a)	Have a substantial adverse effect, either directly or through habitat modifications, on any species identified as a candidate, sensitive, or special status species in local or regional plans, policies, or regulations, or by the California Department of Fish and Game or U.S. Fish and Wildlife Service?					1, 7, 17b, 17o
b)	Have a substantial adverse effect on any riparian habitat or other sensitive natural community identified in local or regional plans, policies, regulations, or by the California Department of Fish and Game or US Fish and Wildlife Service?					3,7, 8a, 17b, 17e, 22d, 22e, 33
c)	Have a substantial adverse effect on state or federally protected wetlands (including, but not limited to, marsh, vernal pool, coastal, etc.) through direct removal, filling, hydrological interruption, or other means?					3, 7, 17n, 33
d)	Have a substantial adverse effect on oak woodland habitat as defined by Oak Woodlands Conservation Law (conversion/loss of oak woodlands) – Public Resource Code 21083.4?					1, 3, 31, 32
e)	Interfere substantially with the movement of any native resident or migratory fish or wildlife species or with established native resident or migratory wildlife corridors or impede the use of native wildlife nursery sites?					1,7, 17b, 17o
f)	Conflict with any local policies or ordinances protecting biological resources, such as a tree preservation policy or ordinance?					32
g)	Conflict with the provisions of an adopted Habitat Conservation Plan, Natural Community Conservation Plan, or other approved local, regional or state habitat conservation plan?					3,4, 171

SETTING: The Guadalupe River, San Tomas Aquino Creek and Los Gatos Creek are the only creeks/wetlands located within the proposed AIA area. The California Tiger Salamander has been identified within two miles of the far south end of the proposed AIA. Agriculturally zoned parcels do not exist within the present or proposed SJC AIA.

DISCUSSION: There are no anticipated potential adverse impacts to any

biological/agricultural or woodland resources due to this project. The proposed Project would not cause or result in any additional development on the affected properties because the modifications to the AIA would only involve potential development restrictions related to building heights and noise-related restrictions or mitigations. The proposed Project would not foster development or other activities that could impact species or their habitats. One of the existing safety goals included in the SJC ALUCP is to incorporate policies that avoid land uses that attract raptors to areas immediately adjacent to runways that could cause a hazard to aviation safety. These land uses include, but are not limited to, landfills and composting facilities. These existing policies would not be affected by the proposed AIA revision. As discussed in the Land Use (K) and Population and Housing (N) sections of this document, adoption of the proposed Project would not result in substantial displacement of development that could result in secondary biological impacts (i.e., relocation of urban development to areas with sensitive biological habitat). Therefore, approval of the AIA revision would not have any adverse effects on biological resources.

MITIGATION: None Required.

E.	CULTURAL RESOURCES					
				IMPACT		
wo	OULD THE PROJECT:	Potentially Significant Impact	<u>Less Than</u> <u>Significant</u> <u>with</u> <u>Mitigation</u> Incorporated	<u>Less Than</u> <u>Significant</u> <u>Impact</u>	<u>No</u> Impact	Source
a)	Cause a substantial adverse change in the significance of a historical resource pursuant to §15064.5 of the CEQA Guidelines, or the County's Historic Preservation Ordinance (Division C17 of County Ordinance Code) – including relocation, alterations or demolition of historic resources?					3, 16, 19, 40, 41
b)	Cause a substantial adverse change in the significance of an archaeological resource pursuant to §15064.5 of the CEQA Guidelines?					3, 19, 40, 41
c)	Disturb any human remains including, those interred outside of formal cemeteries?					3, 19, 40, 41

SETTING: Cultural resources such as the Gonzalez-Peralta and Luis Maria Peralta Adobes, Fallon House, James Lick Mansion, and the Mission Santa Clara-de-Asis exist within the existing AIA. The Mission Santa Clara-de-Asis will be removed from AIA protections with the proposed AIA boundary revision. The Project will not require the destruction or modification of any cultural resources, including those listed above.

DISCUSSION: Approval of the proposed Project will not have potential impacts to cultural resources. The proposed Project will not change any underlying city land use policies or ordinances/laws/regulations applicable to cultural resources.

F.	ENERGY							
		IMPACT						
wo	OULD THE PROJECT:	<u>Potentially</u> <u>Significant</u> <u>Impact</u>	Less Than Significant with Mitigation Incorporated	<u>Less Than</u> <u>Significant</u> <u>Impact</u>	<u>No Impact</u>	Source		
a)	Result in potentially significant environmental impact do to wasteful, inefficient, or unnecessary construction of energy resources during project consumption or operation?					3, 5		
b)	Conflict with or obstruct a state or local plan for renewable energy or energy efficiency?					5		

SETTING: There are currently three energy generating plants within the SJC AIA. These three plants would remain in the SJC AIA. Any new energy generating plants within the SJC AIA would be subject to regulations and requirements as shown in the SJC ALUCP.

DISCUSSION: Approval of the proposed Project will not have potential impacts to energy usage or energy sources. The likelihood of the proposed AIA boundary promoting development that could exacerbate energy demand beyond a significant level would be insignificant. See sections K (Land Use) and N (Population and Housing).

G.	GEOLOGY AND SOILS					
				IMPACT		
wo	OULD THE PROJECT:	Potentially Significant Impact	<u>Less Than</u> <u>Significant with</u> <u>Mitigation</u> <u>Incorporated</u>	<u>Less Than</u> <u>Significant</u> <u>Impact</u>	<u>No Impact</u>	Source
a)	Directly or indirectly cause potential substantial adverse effects, including the risk of loss, injury or death involving:					
	i) Rupture of a known earthquake fault, as delineated on the most recent Alquist-Priolo Earthquake Fault Zoning Map issued by the State Geologist for the area or based on other substantial evidence of a known fault? Refer to Division of Mines and Geology Special Publication 42.					6, 17c, 43
	ii) Strong seismic ground shaking?				\boxtimes	6, 17c
	iii) Seismic-related ground failure, including liquefaction?				\boxtimes	6, 17c, 17n, 18b
	iv) Landslides				\boxtimes	6, 17L, 118b
b)	Result in substantial soil erosion or the loss of topsoil?				\boxtimes	6, 14, 23, 24
c)	Be located on a geologic unit or soil that is unstable, or that would become unstable as a result of the project, and potentially result in on- or off-site landslide, lateral spreading, subsidence, liquefaction or collapse?					2, 3, 17c, 23, 24, 42
d)	Be located on expansive soil, as defined in the report, <i>Soils of Santa Clara County</i> , creating substantial direct or indirect risks to life or property?					14, 23, 24
e)	Have soils incapable of adequately supporting the use of septic tanks or alternative wastewater disposal systems where sewers are not available for the disposal of waste water?					3, 6, 23, 24
f)	Directly or indirectly destroy a unique paleontological resource or site or unique geologic feature?					2, 3, 4, 40, 41

SETTING: The entire area of both the existing AIA and the proposed AIA lies within the Santa Clara County Liquefaction Hazard Zones and within the State Seismic Hazard Zones. The very northern area of the existing AIA lies within the County Compressible Soils Hazard Zones and the County Dike Failure Flooding Hazard Zones, neither of which are located within the proposed AIA boundary.

DISCUSSION: Approval of the proposed Project will not intensify potential impacts to geology and/or soils. The proposed AIA boundary will not promote development or other activities that would impact geology and/or soils.

MITIGATION: None required.

Н.	GREENHOUSE GAS EMISSIONS					
				IMPACT		
w	OULD THE PROJECT:	Potentially Significant Impact	<u>Less Than</u> <u>Significant</u> <u>with</u> <u>Mitigation</u> <u>Incorporated</u>	<u>Less Than</u> <u>Significant</u> <u>Impact</u>	<u>No</u> Impact	Source
a)	Generate greenhouse gas emissions, either directly or indirectly, that may have a significant impact on the environment?					5,29, 30
b)	Conflict with any applicable plan, policy or regulation of an agency adopted for the purpose of reducing the emissions of greenhouse gases?					5,29, 30

SETTING: There are a small number of parcels with point source pollution contributors (e.g., sewage treatment plants, oil refineries, paper and pulp mills, chemical, automobile, and electronics manufacturers, or other factories) that would be added to the proposed AIA expansion area. Any changes to the land use plans or regulations affecting these parcels would become subject to ALUC compatibility determinations.

DISCUSSION: The proposed Project does not affect any existing land uses, nor does it affect any future development projects unless changes to existing land use plans or regulations are needed to allow those future development projects. None of the parcels with pollution contributors are within the ALUCP's designated safety zones. Therefore, the only potential effect of the proposed Project on GHG emissions would be minor limitations on the intensity of newly proposed such uses to ensure compatibility with the ALUCP's height and noise policies. Any such limitations would likely decrease, not increase, GHG emissions.

As discussed in sections K (Land Use) and N (Population and Housing), approval of the proposed Project will not result in significant displacement of residential, commercial, industrial, or other uses that could lead to increased vehicle miles traveled and associated GHG emissions. Therefore, the cumulative effect of individual automobiles on greenhouse gas emissions will also be insignificant. Furthermore, with government mandates encouraging electric vehicle usage, the anticipated greenhouse gas emissions from automobiles should remain stable, if not be reduced or significantly reduced, in the near and distant future.

I.	HAZARDS & HAZARDOUS MATERIALS					
				IMPACT		
wc	OULD THE PROJECT:	Potentially Significant Impact	<u>Less Than</u> <u>Significant</u> <u>with</u> <u>Mitigation</u> Incorporated	<u>Less Than</u> <u>Significant</u> <u>Impact</u>	<u>No</u> Impact	Source
a)	Create a significant hazard to the public or the environment through the routine transport, use, or disposal of hazardous materials?				\boxtimes	1, 3, 4, 5
b)	Create a significant hazard to the public or the environment through reasonably foreseeable upset and accident conditions involving the release of hazardous materials into the environment?					2, 3, 5
c)	Emit hazardous emissions or handle hazardous or acutely hazardous materials, substances, or waste within 1/4 mile of an existing or proposed school?					46
d)	Be located on a site which is included on a list of hazardous materials sites compiled pursuant to Government Code Section 65962.5 and, as a result, would it create a significant hazard to the public or the environment?					47
e)	For a project located within an airport land use plan referral area or, where such a plan has not been adopted, within two miles of a public airport or public use airport, or in the vicinity of a private airstrip, would the project result in a safety hazard, or excessive noise for people residing or working in the project area?					3, 22a
f)	Impair implementation of or physically interfere with an adopted emergency response plan or emergency evacuation plan?				\boxtimes	5, 48
g)	Expose people or structures either directly or indirectly to a significant risk of loss, injury or death involving wildland fires?					4, 17g

SETTING: There are a wide variety of current and historic land uses within the SJC AIA, many of which may use hazardous materials or be contaminated with hazardous wastes.

DISCUSSION: The proposed Project does not affect any existing land uses, nor does it affect any future development projects unless changes to existing land use plans or regulations are needed to allow those future development projects. One of the main purposes of the SJC AIA is to help decision makers avoid adopting or amendment land use policies or regulations that could increase safety hazards for people residing or working in or around SJC. Thus, reducing airport-related hazards within the vicinity of the airport is an essential component of establishing the boundaries of an AIA. The proposed AIA reflects the Safety Zones due to airport operations based on the updated SJC 2020 Airport Master Plan. The proposed AIA will ensure that the adoption or amendment of any land use policies or zoning or building regulations would be subject to review by the ALUC for consistency with the SJC ALUCP, including the ALUCP's safety policies. The ALUCP's safety policies also address off-airport safety compatibility concerns including restrictions on the aboveground storage of fuel or other hazardous materials. As noted above, there is no change to the AIA boundary with respect to the parcels in the designated safety zones. The existing high-risk areas will remain within the proposed AIA boundary, and, as such, the proposed AIA boundary will not result in any additional Hazard or Hazardous Materials impacts.

MITIGATION: None required.

J.	HYDROLOGY AND WATER QUALITY						001100-
				IMPACT			SOURCE
Wo	uld the project:		Potentially Significant Impact	Less Than Significant With Mitigation Incorporated	Less Than Significant Impact	<u>No</u> Impact	
a)	Violate any water quality standards or waste discharg requirements or otherwise substantially degrade surface or ground water quality?	je				\boxtimes	34, 36
b)	Substantially decrease groundwater supplies or interfere substantially with groundwater recharge such that the project may impede sustainable groundwater management of the basin?						3, 4
c)	Substantially alter the existing drainage pattern of the site or area, including through the alteration of the course of a stream or river or through the addition of impervious surfaces, in a manner which would:	;					3, 17n,
i) II)	Result in substantial erosion or siltation on- or off-site Substantially increase the rate or amount of surface runoff in a manner which would result in flooding on- offsite;					\boxtimes	3, 17p 1, 3, 5, 36, 21a
III)	Create or contribute runoff water which would exceed the capacity of existing or planned stormwater drainage systems or provide substantial additional sources of polluted runoff; or	1				\boxtimes	1, 3, 5
IV)	Impede or redirect flood flows?					\boxtimes	3, 17p, 18b, 18d
d)	In flood hazard, tsunami, or seiche zones, risk release of pollutants due to project inundation?	е				\boxtimes	3, 18b, 18d
e)	Conflict with or obstruct implementation of a water quality control plan or sustainable groundwater management plan?						2, 3, 4, 17p

SETTING: The Guadalupe River, San Tomas Aquino Creek and Los Gatos Creek are the only creeks/ wetlands located within the proposed AIA. There are areas subject to flooding near the northern end of the proposed AIA that will no longer be subject to ALUC review; alternatively, there are areas subject to flooding near the southern end of the proposed AIA that would become subject to ALUC review.

DISCUSSION: No potential impacts to hydrology and/or water quality are anticipated due to a revision of the AIA boundary. Furthermore, the proposed AIA boundary would have minimal likelihood of promoting development or other activities that would impact drainage/runoff, water quality, ground water or hydrology. Any potential development within the proposed AIA would continue to be subject to all applicable water quality laws, regulations and ordinances implemented by other local, state, and federal government agencies.

K. LAND USE								
		IMPACT				SOURCE		
wo	OULD THE PROJECT:	<u>Potentially</u> <u>Significant</u> <u>Impact</u>	Less Than Significant With Mitigation Incorporated	<u>Less</u> <u>Than</u> <u>Significant</u> <u>Impact</u>	<u>No</u> Impact			
a)	Physically divide an established community?				\boxtimes	2, 4		
b)	Cause a significant environmental impact due to a conflict with any land use plan, policy, or regulation adopted for the purpose of avoiding or mitigating an environmental effect?					8a, 9, 18a		

SETTING: The predominant land uses within the existing and proposed SJC AIA are urban with essentially no agricultural uses beyond those of individual "backyard" gardens.

DISCUSSION: To ensure consistency between an amended ALUCP and the land use policies of the affected local jurisdictions, state law requires that, within 180 days upon receipt of an ALUC-approved ALUCP amendment, the affected local jurisdiction(s) shall amend their General Plan(s) if necessary to address any inconsistencies with the amended ALUCP. (Government Code § 65302.3.) Therefore, after approval of an ALUCP amendment revising the AIA boundary, the Cities of San José and Santa Clara may need to amend their General Plan or otherwise amend or adopt zoning or building regulations pertaining to the following:

- 1. Require avigation easements throughout the new AIA (policy G-5 of the ALUCP),
- 2. Require property owner or tenant notification of the proximity of the property to the Airport (Policy N-5 of the ALUCP),
- 3. Require maximum of 45 dB interior noise for residential construction/reconstruction within the noise contours pursuant to guidelines shown in Table 4-1 of the ALUCP (Policy N-4 and Table 4-1 of the SJC ALUCP), and
- 4. Adopt General Plan or zoning land use restrictions reflecting the new AIA boundary.

As discussed in Section N (Population and Housing), the proposed Project will not significantly displace development or otherwise directly or indirectly result in any other adverse land use impacts.

The proposed AIA will remove certain parcels near the north/northeast end of the updated AIA (see Figures 7a through 7d, below), and add certain other parcels on the western side of downtown San Jose and to the southern end of the AIA (see Figures 8a through 8c, below).

The areas being removed under the proposed AIA boundary comprise approximately 2,700 acres and are generally located between Highway 237 and Tasman Drive from Great America Parkway to the Guadalupe River; between Tasman Drive and Mission College Boulevard from Great America Parkway to San Tomas Aquino Creek, which includes California's Great

America; and between The Alameda and the Capitol Corridor tracks from Walsh Avenue to the Rose Garden neighborhood of San José (see San Jose and Santa Clara Land Use Designations/CNEL Contours and Proposed AIA map and Street-by-Street Perimeter w/ Intersections map—Figures 1-6 on Pages 3 to 8 of this report). These areas are already significantly developed; therefore, there is limited potential for new development or exposure of additional people to airport noise. If the proposed Project is adopted by the ALUC, the future adoption or amendment of land use policies or building regulations in the removed areas will not be subject to review for compatibility with the SJC ALUCP as those areas will no longer be within the AIA.

The parcels south of the SJC airport that will be added to the AIA comprise approximately 3,200 acres bordered by Monterey Road (Highway), Highway 87, West Alma Avenue and Interstate 280. These parcels are predominantly zoned Residential Neighborhood, Mixed Use Neighborhood, Heavy Industrial and Urban Residential along with limited areas zoned Open Space, Parklands, and Habitat. The area being added at the western edge of downtown San José comprises approximately 85 acres. These parcels are predominantly zoned Downtown, Residential Neighborhood and Commercial Downtown, along with other small areas zoned Open Space, Parklands, and Habitat. These areas are mostly developed. (See Figures 7a through 7d on pages 21-24 of this document for maps of the areas to be added.)

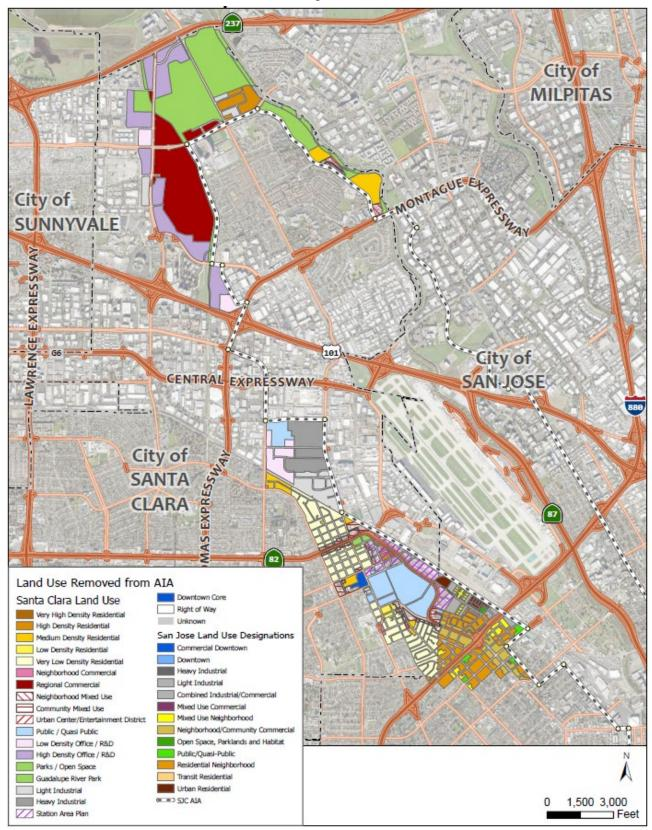
Being included in the AIA will not affect any existing uses of newly added parcels, but will require that any proposed amendments to the respective general plans, specific plans, zoning regulations, or building regulations affecting these areas be first referred to and reviewed by the ALUC for consistency with the ALUCP before being adopted. This could affect future development or redevelopment of the added parcels. However, this would have minimal impact on the development potential of the added parcels for the following reasons.

The SJC ALUCP's height policies require that any structure that penetrates the Federal Aviation Regulations Part 77 surfaces (FAR Part 77) or exceeds 200 feet above ground level (AGL) is presumed to be a hazard to air navigation and incompatible with the ALUCP unless the Federal Aviation Administration (FAA) issues a "No Hazard Determination." (SJC ALUCP, pp. 4-5, 4-7, Policies H-1, H-2, T-1, T-2.) However, these height policies are unlikely to affect future development or redevelopment of any of the newly-added parcels because these parcels are quite distant from SJC and therefore are highly unlikely to penetrate any of the FAR Part 77 surfaces.

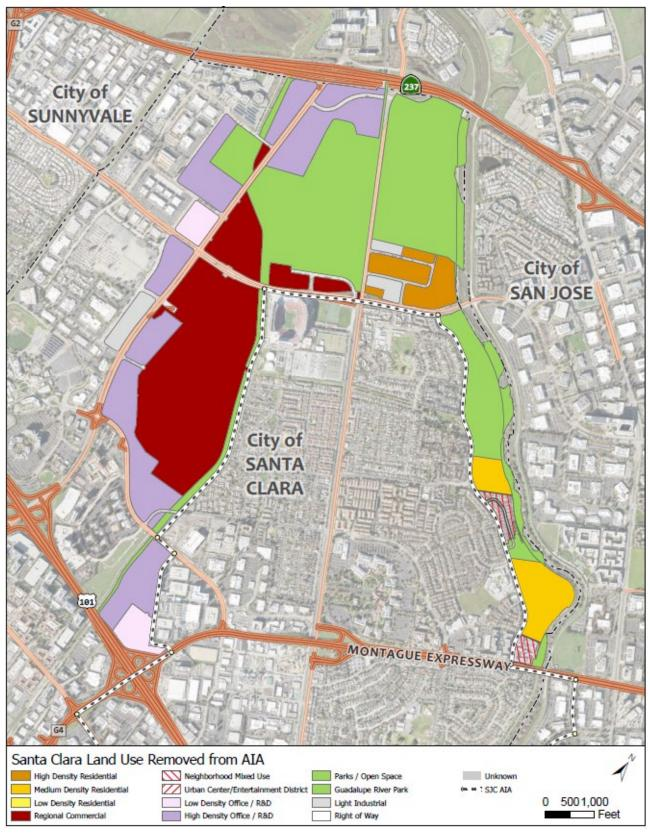
The ALUCP's noise compatibility policies establish acceptable and unacceptable noise limits for different types of land uses (SJC ALUCP, pp. 4-5 through 4-6, Policies N-1 through N-7, Table 4-1). Compliance with these policies will have minimal effect on the future development or redevelopment of the added properties because current building codes already require mitigation to achieve acceptable interior noise standards.

For the reasons described above, the proposed Project would have minimal impact on the future development or redevelopment potential of the parcels added to the AIA. Therefore, the potential for the Project to promote or otherwise result in a reduction in land use density within the AIA and attendant increase in land use density outside the AIA (i.e., displacement of development) or any other adverse land use impacts is less than significant.

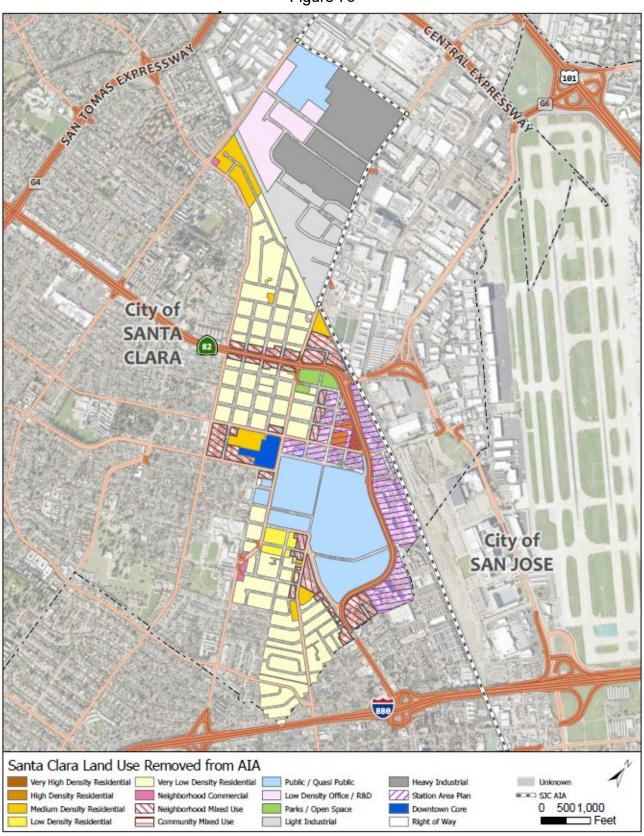




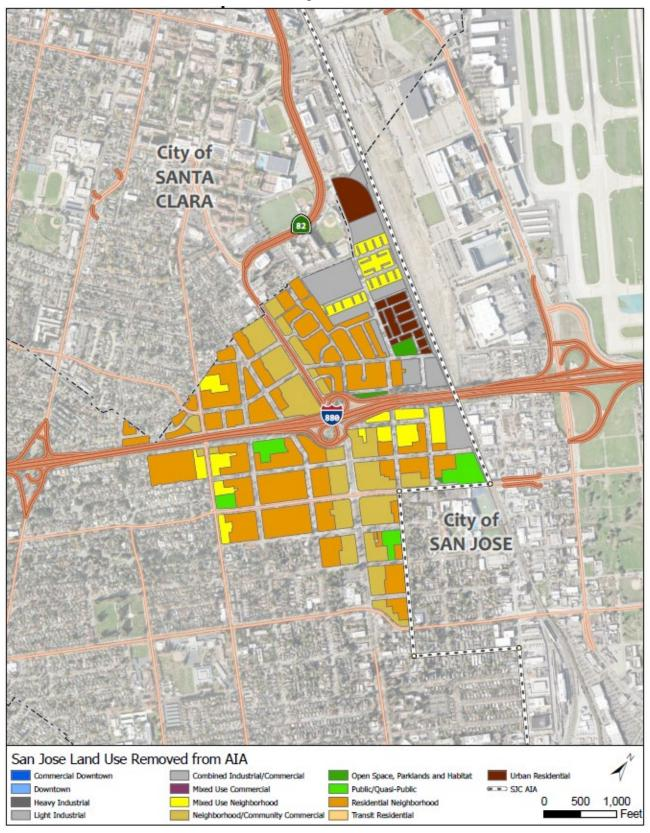




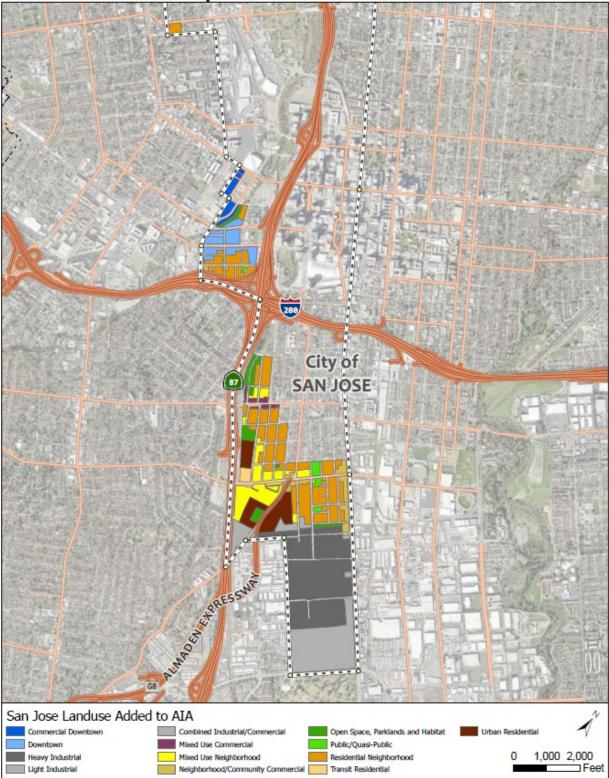




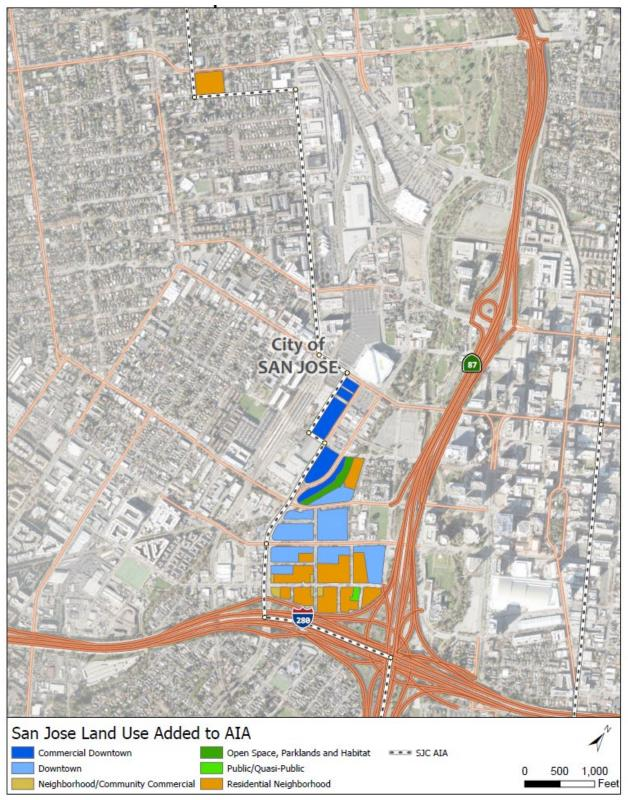
San Jose International Airport Lands to be **Removed** from Airport Influence Area with Cities of San Jose and Santa Clara Land Use Designations Figure 7d



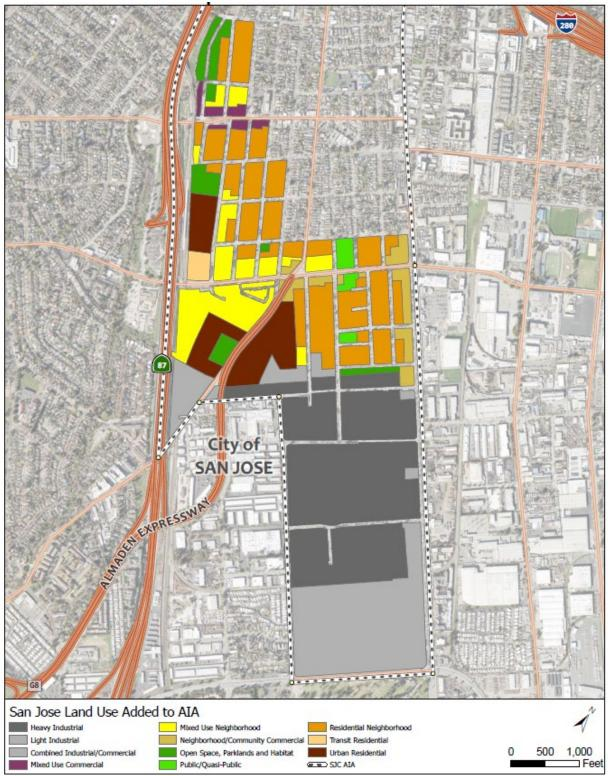




San Jose International Airport Lands to be **Added** to Airport Influence Area with Cities of San Jose and Santa Clara Land Use Designations Figure 8b







L. MINERAL RESOURCES								
		IMPACT				SOURCE		
wo	OULD THE PROJECT:	<u>Potentially</u> <u>Significant</u> <u>Impact</u>	Less Than Significant with Mitigation Incorporated	<u>Less Than</u> <u>Significant</u> <u>Impact</u>	<u>No</u> Impact			
a)	Result in the loss of availability of a known mineral resource that would be of value to the region and the residents of the state?				\boxtimes	1, 2, 3, 6, 44		
b)	Result in the loss of availability of a locally-important mineral resource recovery site delineated on a local general plan, specific plan or other land use plan?				\boxtimes	1, 2, 3, 6, 8a		

SETTING: No known mineral resources of any significance exist within the present AIA boundary or within the proposed AIA boundary.

DISCUSSION: Approval of the proposed Project will not have potential impacts to mineral resources. The proposed Project will not promote development or other activities that would impact mineral resources.

MITIGATION: None required.

M. NOISE									
			IMPAC	TS					
wc	OULD THE PROJECT RESULT IN:	Potentially Significant Impact	<u>Less Than</u> <u>Significant with</u> <u>Mitigation</u> Incorporated	Less Than Significant Impact	<u>No Impact</u>				
a)	Generation of a substantial temporary or permanent increase in ambient noise levels in the vicinity of the project in excess of standards established in the local general plan or noise ordinance, or applicable standards of other agencies?					8a, 13, 22a, 49, 50			
b)	Generation of excessive groundborne vibration or groundborne noise levels?				\bowtie	13, 49, 50			
c)	For a project located within the vicinity of a private airstrip or an airport land use plan referral area or, where such a plan has not been adopted, within two miles of a public airport, public use airport, or private airstrip, would the project expose people residing or working in the project area to excessive noise levels?					1, 5, 22a			

SETTING: The major source of noise within the vicinity of the existing and proposed AIA boundary is aircraft operations at SJC. Other major sources of temporary noise are California's Great America and Levi's Stadium. These two sources have irregular noise levels which can be significant for several hours on select days.

DISCUSSION: Approval of the proposed Project will require the Cities of San Jose and Santa Clara to refer proposed adoptions or amendments to their General Plans, Specific Plan(s), Zoning Ordinances, and building regulations to the ALUC for a determination of consistency with the ALUCP before adoption. As explained above in the Land Use section (K), the proposed Project would remove some parcels from the AIA and add other parcels to the AIA based on whether those parcels are located within the modeled 65 dB + 50 percent CNEL contour for SJC. The ALUC's mission is "to protect public health, safety, and welfare by ensuring the orderly expansion of airports and the adoption of land use measures that minimize the public's exposure to excessive noise and safety hazards within areas around public airports." (Pub. Util. Code § 21670(a)(2).) The AIA boundary ensures that the ALUCP encompasses the appropriate lands to fulfill this mission.

As part of the City of San Jose's preparation of the Airport Master Plan EIR, an analysis of annual aircraft operations and related noise levels for SJC were forecasted to prepare CNEL noise exposure maps. The City's aircraft operational assumptions for calculating the airport noise curves were based on the 2037 operations forecast of 237,710.

To establish the revised AIA, which must cover at least the next 20 years, the ALUC assumed annual operations of 356,565, which is 50% more than the City's forecast. The rationale for the 50 percent increase is explained below.

- Since land use decisions cannot be easily undone after development has been permitted, it is prudent, when significant doubts are present, for the ALUC to be more protective to avoid the potential harms that it is charged with minimizing. This is best achieved by using the most recent data.
- Details of the forecast used in the master plan can be found in the SJC 2020 EIR, Appendix C, *Airport Master Plan Demand Forecast Update*, dated June 2, 2017.¹ By April 2020, when the San Jose City Council approved the update to the Airport Master Plan, three more years of airport data had become available (2017-2019). Year-over-year growth of operations for those years was 12 percent, 11 percent, and 19 percent respectively a total of 49 percent growth during a period for which 9.3 percent growth would have been expected using the growth rate required for 2016 actuals to reach the 2022 forecast found in Table 10 of Appendix C.
- The fact that actual operations greatly exceeded the forecast at the very start of the forecast period invites examination of the forecast methodology. Appendix C indicated that the forecast for passenger operations is grounded in the forecast for passenger demand and that domestic passenger demand (the vast majority of passenger demand at SJC) was forecasted using a formula derived from a regression analysis of historical data from 1990-2014. It is worth noting that embedded within this 24-year period is a 12-year period during which operations fell 58 percent (Compound Annual Growth Rate (CAGR) -7.0 percent). Over the 24 years considered, total passengers grew at 1.4 percent CAGR. While the prediction formula should not be confused with the data inputs to that formula (mainly forecasts for regional income, average airfares, and the U.S. unemployment rate), the ALUC is mindful of the possibility that a formula for predicting growth that is derived from regression over a

¹ SJC AIRPORT MASTER PLAN UPDATE <u>https://www.sanjoseca.gov/your-government/departments-offices/planning-building-code-enforcement/planning-division/environmental-planning/environmental-review/completed-eirs/sjc-airport-master-plan-update</u>

long period of modest net growth might understate growth during periods when growth is more robust.

- The COVID pandemic was in its infancy when the San Jose City Council adopted the master plan update in April 2020, which clouded the growth forecast. Actual data shows that 2022 airport operations were 98.9 percent of the value forecast for 2022 in 2017, despite the demand suppressed by the pandemic.
- The CAGR of operations from 2012-2022 the most recent decade for which annual data is available was 3.2 percent. This is almost double the 1.67 percent CAGR forecasted for the 2018-2037 planning period in the master plan update. Again, this growth occurred despite the demand suppressed by the pandemic.
- The 356,565 annual operations represents a 3.1 percent CAGR in operations from 2019 levels (2019 was the last full year for which data was available when the update to the Master Plan was adopted). The ALUC believes there is substantial evidence in the record that this level of demand is consistent with the airport's current capacity, even without the expansion planned for SJC.
- This 3.1 percent CAGR is less than the 3.2 percent CAGR seen during the decade 2012-2022, which included the pandemic.
- It is reasonable to assume that operations might increase rapidly for the next few years, as demand suppressed by the pandemic recovers. If operations were to reach 2019 levels by the end of 2025, the ALUC's forecast would be met if SJC operations were to experience 4.6 percent CAGR during the remainder of the planning period. This is below the 5.9 percent CAGR of operations for the 2010s and below the 6.8 percent CAGR of passengers for the 1990s.
- The ALUC must ensure that the ALUCP reflects the anticipated growth of the airport during at least the next 20 years, which is through 2044 and an additional 7 years beyond the City's forecast. (Pub. Util. Code § 21675(a).)
- The FAA's Neighborhood Environmental Survey (NES) provides additional reasons for caution when drawing airport noise contours for land use planning purposes. In perhaps the most comprehensive and rigorous study of community response to airplane noise done in the United States for almost 50 years, the NES estimated that 60.1 percent to 70.9 percent of residents within the 65 dB DNL noise contour were 'highly annoyed' by airplane noise at the time of the survey in 2016. This is a stark contrast with the former 12.3 percent estimate for highly annoyed people within the 65 dB DNL noise contour, which was adopted by the FAA in the 1970s and reaffirmed in 1992. Noise contours based on more protective assumptions provide some cushion for members of the community affected by ALUC decisions that are consistent with NES findings and with the ALUC's charter.

The noise curves upon which the revised AIA are based were developed using the same noise modeling data developed by BridgeNet International (2019) referenced in the 2020 Airport Master Plan update, but with airport operations increased by 50 percent. The noise modeling and analysis by BridgeNet International reflects the projected reduction of noise at the north end of SJC due to new aircraft types, significantly reducing much of the noise impact to parcels in that area. The overall noise impact reduction is also reflective of the permanent non-activity and

decommissioning of Runway 11/29 along the western edge of SJC which was formally closed by SJC with approval by the FAA and Caltrans. The Federal Aviation Administration's (FAA) Aviation Environmental Design Tool (AEDT) Version 2d was used to prepare CNEL noise exposure maps based on the FAA aircraft noise level database and airport operational factors. The AEDT software was developed by the FAA and represents the federally sanctioned and preferred method for analyzing aircraft noise exposure.

The proposed change in the AIA boundary directly reflects the revised noise contour with the effect that the parcels being removed from the AIA will no longer being subject to excessive noise (\geq 65 dB) and therefore no longer need protection from the ALUCP.

For the parcels south of the SJC airport that will be added to the proposed AIA, they will potentially benefit from the requirement that any proposed adoptions or amendments to the General Plans, Specific Plan(s), Zoning Ordinances, and building regulations that apply to their properties will be referred to the ALUC for a determination of consistency with the ALUCP policies before adoption. This includes ALUCP policies requiring sound attenuation strategies and materials being incorporated into new construction.

MITIGATION: None required.

N. POPULATION AND HOUSING								
		IMPACT SOUR						
wo	OULD THE PROJECT:	<u>Potentially</u> <u>Significant</u> <u>Impact</u>	<u>Less Than</u> <u>Significant with</u> <u>Mitigation</u> <u>Incorporated</u>	<u>Less Than</u> <u>Significant</u> <u>Impact</u>	<u>No</u> Impact			
a)	Induce substantial unplanned population growth in an area, either directly (for example, by proposing new homes and businesses) or indirectly (for example, through extension of roads or other infrastructure)?					1, 3, 4		
b)	Displace substantial numbers of existing housing or people, necessitating the construction of replacement housing elsewhere?					1, 2, 3, 4		

SETTING: Essentially, the entire southern end of the proposed AIA lying between Interstate 280 and Curtner Avenue is "built out" with commercial or industrial uses. The likelihood of anything more significant than small-scale residential infill development is low and substantial residential development would be highly unlikely. In either case, a rezone or Specific Plan would be necessary, either of which would need to be brought to the ALUC for evaluation and a consistency determination. A majority of the area between Montague Expressway and Highway 237, all within the City of Santa Clara, is also mostly "built out" with relatively little additional area available for further development beyond the several high-density residential and mixed-use projects which are currently under construction or approved.

DISCUSSION: The proposed AIA boundary would add approximately 3,200 acres to the AIA in select areas and eliminate approximately 2,700 acres from the AIA in other areas. (See Figures 7a through 7d for areas to be removed, and Figures 8a through 8c for areas to be added.) The

question is whether the net effect of these changes could cause direct or indirect "growth inducing impacts" or secondary effects (e.g., air quality, transportation) associated with potentially displacing new development that would otherwise be located within the proposed AIA to areas outside the proposed AIA in a way that could cause potentially significant environmental impacts.

When an AIA boundary expands to cover new areas, if application of the ALUCP policies to those new areas could prohibit or otherwise restrict new development or redevelopment of those areas, there is a potential for future development and the accompanying increase in population to occur elsewhere. In light of the nature of the ALUCP policies that would apply to the newly-added areas, any displacement is highly unlikely to occur. This is because the added areas are on the fringes of the AIA and, therefore, the applicable ALUCP policies applicable to these areas would have minimal impact on future development/redevelopment because they would be limited to building heights and noise-related restrictions and mitigations.

To evaluate the possibility of this occurrence, County Planning Office staff conducted a GIS-based survey of properties near the southern end of the proposed AIA which are currently outside of the existing AIA that would be included in the proposed AIA. The General Plan Land Use maps of the Cities of San José and Santa Clara were used to analyze the type and density of development that could occur in each of these areas that might be affected by the ALUCP's noise or height policies. A vacant land analysis was also prepared to determine if vacant lands designated for development could be negatively affected by existing ALUCP policies.

As mentioned in the opening paragraph of this section, approximately 3,200 acres of land will be added to the AIA. Included within the 3,200 acres are lands bordered by Monterey Road (Highway), Highway 87, West Alma Avenue and Interstate 280 which are predominantly zoned Residential Neighborhood, Mixed Use Neighborhood, Heavy Industrial and Urban Residential along with limited areas zoned Open Space, Parklands, and Habitat. (See Figure 8c). There would be essentially no impact to this area by being included within the proposed AIA boundary as the area is fully developed or has a zoning designation that limits development such that the SJC ALUCP's height and noise policies would otherwise limit potential development. These areas are not within the more restrictive SJC ALUCP safety zones. Potential noise-sensitive land uses, such as schools, religious congregations, hospitals, auditoriums, and amphitheaters in this area would be discouraged but not prohibited.

The 85 acres being added to the AIA at the western edge of downtown San José are also mostly developed. (See Figure 8b). These parcels are predominantly zoned Downtown, Residential Neighborhood and Commercial Downtown, along with other small areas zoned Open Space, Parklands, and Habitat. Specifically, eleven properties are currently either vacant or underdeveloped, most of which are zoned Downtown Primary Commercial or Commercial Pedestrian. Some of the parcels in this area are earmarked for development as part of the Diridon Station Area Plan which fully encompasses the Google-sponsored Downtown West Mixed-Use Plan area. The City of San Jose previously referred General Plan and zoning ordinance amendments for both of these areas to the ALUC and were considered by the ALUC for compatibility with the SJC Comprehensive Land Use Plan.

At the April 30, 2014, ALUC meeting, the ALUC found the Diridon Station Area Plan (City File No. PP09-163) consistent with the SJC CLUP. However, at the December 16, 2020, ALUC meeting, the ALUC found the Diridon Station Area Plan <u>Amendment</u> (City File No. GP20-007),

inconsistent with the SJC CLUP due to safety, height and noise policy conflicts. Additionally, at the December 16, 2020, ALUC meeting, the ALUC found the General Plan Amendment and Rezoning for the Downtown West Mixed-Use Plan (City File Nos. GP19-009, PDC19-039) to be inconsistent with the SJC CLUP due to height and noise policy conflicts.

The Diridon Station Area Plan and Downtown West Mixed-Use Plan inconsistency determinations were forwarded to the appropriate City of San José staff for consideration by the San José City Council. On May 25, 2021, the San José City Council considered the Diridon Station Area Plan and the Downtown West Mixed-Use Plan for a potential override vote. The City Council overruled the ALUC determination that the Downtown West Mixed-Use Plan was inconsistent with the noise and height policies as defined in the SJC CLUP. The San José City Council also overruled the ALUC's inconsistency determination for the Downtown West Mixed-Use Plan. The development of parcels proposed to be added that are within the Diridon Station Area Plan and Downtown West Mixed-Use Plan would therefore not be subject to further ALUCP consistency determinations unless the City of San Jose proposed further amendments to the land use policies or zoning or building regulations for those areas.

In the City of Santa Clara, approximately 1,600 acres would be removed from the proposed AIA boundary. The majority of this land is currently zoned High-Density Office/RD, Medium Density Residential, Parks/Open Space, and Regional Commercial. These areas are already fully developed as industrial/business parks, institutional and/or residential uses. Therefore, the potential for substantial new development or redevelopment to occur because of the removal of these areas from the proposed AIA is unlikely.

The area proposed to be added to the AIA is approximately 3,200 acres, less than 3 percent of the total urban area (approximately 130,000 acres) of the cities of San José and Santa Clara combined. Therefore, any potential displacement from the 3,200 acres could be readily absorbed by those cities without the need to expand beyond the existing city boundaries.

In summary, there is negligible potential for displacement of development from the proposed Project. Any displacement that might occur from the areas added to the AIA would be more than offset by the areas removed from the AIA. Therefore, any resulting secondary environmental impacts would be less than significant.

O. PUBLIC SERVICES							
	IMPACT SO						
WOULD THE PROJECT:	Potentially <u>Significant</u> <u>Impact</u>	Less Than Significant with Mitigation Incorporated	<u>Less Than</u> <u>Significant</u> <u>Impact</u>	<u>No Impact</u>			
 a) Result in substantial adverse physical impacts associated with the provision of new or physically altered governmental facilities, need for new or physically altered governmental facilities, the construction of which could cause significant environmental impacts, in order to maintain acceptable service ratios, response times or other performance objectives for any of the following public services: i) Fire Protection? ii) Police Protection? iii) School facilities? iv) Parks? 					1, 3, 5 1, 3, 5 1, 3, 5 1, 3, 5, 1, 3, 5, 17h		
v) Other public facilities?				\boxtimes	1, 3, 5		

SETTING: The subject area is highly urbanized and includes numerous schools, parks, the San José and Santa Clara police stations and numerous neighborhood fire stations in both cities.

DISCUSSION: Approval of the proposed Project will not have potential impacts to public services. The difference in public service needs is essentially negligible as both the existing and proposed AIA areas are currently served by adequate and fully developed public services. Additionally, the need for public services will not significantly change as negligible residential or commercial development may shift in location but the difference in intensity or demand for public services from any development shifts would be negligible.

MITIGATION: None required.

P. RECREATION							
		IMPACT				SOURCE	
wc	OULD THE PROJECT:	Potentially Significant Impact	Less Than Significant with Mitigation Incorporated	<u>Less Than</u> <u>Significant</u> <u>Impact</u>	<u>No Impact</u>		
a)	Increase the use of existing neighborhood and regional parks or other recreational facilities such that substantial physical deterioration of the facility would occur or be accelerated?				\boxtimes	1, 2, 4, 5, 17h	
b)	Include recreational facilities or require the construction or expansion of recreational facilities which might have an adverse physical effect on the environment?				\square	1, 3, 4, 5	

SETTING: Several parks currently exist within the present AIA boundary. These include the Ulistac Natural Area, Lick Mill Park, Live Oak Park, Guadalupe Gardens and the Guadalupe River Trail, as well as numerous smaller neighborhood parks.

DISCUSSION: Approval of the proposed Project will not have potential impacts to recreation/recreational opportunities. The proposed AIA would remove the Ulistac Natural Area from the AIA, but this would have minimal effect on this resource as the Ulistac Natural Area is undeveloped parkland. Roberto Antonio Balermino Park and Bellevue Park would be added to the revised AIA. The difference in recreational opportunities is essentially negligible as one larger area is removed and two smaller areas are added. Additionally, the amount of usage of or demand for recreational facilities will not significantly change because any shift in residential development would be negligible.

MITIGATION: None required.

Q. TRANSPORTATION								
			IMPACT					
wo	OULD THE PROJECT:	Potentially Significant Impact	Less Than Significant with Mitigation Incorporated	<u>Less Than</u> <u>Significant</u> <u>Impact</u>	<u>No</u> Impact			
a)	Conflict with a program, plan, ordinance or policy addressing the circulation system, including transit, roadway, bicycle and pedestrian facilities?				\boxtimes	1, 4, 5, 6, 7, 51		
b)	Conflict or be inconsistent with CEQA Guidelines Section 15064.3, subdivision (b)? ₂				\boxtimes	6, 49, 50, 52		
c)	Substantially increase hazards due to a geometric design feature (e.g., sharp curves or dangerous intersections) or incompatible uses (e.g., farm equipment)?				\boxtimes	3, 5, 6,7		
d)	Result in inadequate emergency access?					1, 3, 5, 6, 7, 17s, 17t, 51, 52		

SETTING: The proposed AIA area has significant transportation resources within its boundaries: US Highway 101, Interstates 280 and 880, California Highway 87 (Guadalupe Parkway). The northern boundary of the existing AIA is California Highway 237, and Montague and Central Expressways traverse different areas of both the existing and the proposed AIA. Diridon Station serves train lines that traverse the existing and proposed AIA. Diridon Station serves as part of the boundary for the proposed AIA and is within one block of the existing AIA boundary.

DISCUSSION: Approval of the proposed Project will not have potential adverse transportation or traffic related impacts. As discussed under the Population and Housing (N) section, the proposed AIA boundary would result in negligible, if any, displacement of development from areas added to the AIA.

² The provisions of this section shall apply prospectively as described in section 15007.

R. TRIBAL CULTURAL RESOURCES							
		IMPACT				SOURCE	
WOULD THE PROJECT:		<u>Potentially</u> <u>Significant</u> <u>Impact</u>	<u>Less Than</u> <u>Significant</u> <u>with</u> <u>Mitigation</u> <u>Incorporated</u>	<u>Less Than</u> <u>Significant</u> <u>Impact</u>	<u>No Impact</u>		
tril se the the	ause a substantial adverse change in the significance of a bal cultural resource, defined in Public Resources Code action 21074 as either a site, feature, place, cultural landscape at is geographically defined in terms of the size and scope of e landscape, sacred place, or object with cultural value to a alifornia Native American tribe, and that is:						
i.	Listed or eligible for listing in the California Register of Historical Resources, or in a local register of historical resources as defined in Public Resources Code section 5020.1(k), or					41, 42	
ii.	A resource determined by the lead agency, in its discretion and supported by substantial evidence, to be significant pursuant to criteria set forth in subdivision (c) of Public Resources Code Section 5024.1. In applying the criteria set forth in subdivision (c) of Public Resource Code Section 5024.1, the lead agency shall consider the significance of the resource to a California Native American tribe.					41, 42	

SETTING: No known tribal cultural resources exist within either the existing or proposed AIA boundary.

DISCUSSION: Approval of the proposed Project will not have potential impacts to tribal cultural resources. The proposed AIA boundary will not promote development or other activities that would impact tribal or cultural resources.

			IMPA	СТ		SOURCE
wo	OULD THE PROJECT:	Potentially <u>Significant</u> <u>Impact</u>	Less Than Significant with Mitigation Incorporated	<u>Less Than</u> <u>Significant</u> <u>Impact</u>	<u>No Impact</u>	
a)	Require or result in the relocation or construction of new or expanded water, wastewater treatment or storm water drainage, electric power, natural gas, or				\boxtimes	3,6,7
	telecommunications facilities, the construction or relocation of which could cause significant environmental effects?					
b)	Have sufficient water supplies available to serve the project and reasonably foreseeable future development during normal, dry and multiple dry years				\boxtimes	1, 3, 6, 24b
c)	Result in a determination by the wastewater treatment provider which serves or may serve the project that it has inadequate capacity to serve the project's projected demand in addition to the provider's existing commitments?					1, 3, 6,7
d)	Generate solid waste in excess of State or local standards, or in excess of the capacity of local infrastructure, or otherwise impair the attainment of solid waste reduction goals?				\boxtimes	1, 3, 5,6
e)	Be in non-compliance with federal, state, and local management and reduction statutes and regulations related to solid waste?				\boxtimes	3,5, 6

SETTING: The San José-Santa Clara Regional Wastewater Facility is located approximately one mile northeast of the current northern AIA boundary and 1.5 miles northeast of the proposed northern AIA boundary. As noted in Section F (Energy) above, currently there are three energy generating plants within the SJC AIA. These three plants would remain within the proposed SJC AIA.

DISCUSSION: Approval of the proposed AIA boundary will not have potential impacts to utilities or service systems. Reducing the area subject to ALUC consistency review north of SJC and increasing the area subject to ALUC review south of SJC would have a net zero effect on utilities and service systems as any growth inducing aspect of the AIA change and the associated demand for additional wastewater, energy generation or other utilities and service systems would be negligible.

MITIGATION: None required.

Т.	T. WILDFIRE						
			IMPACT			SOURCE	
	ocated in or near state responsibility areas or lands classified very high fire hazard severity zones, would the project:	<u>Potentially</u> <u>Significant</u> <u>Impact</u>	Less Than Significant <u>with</u> <u>Mitigation</u> Incorporated	<u>Less Than</u> <u>Significant</u> <u>Impact</u>	<u>No Impact</u>		
a)	Substantially impair an adopted emergency response plan or emergency evacuation plan?				\boxtimes	1, 2, 3, 6, 17s	
b)	Due to slope, prevailing winds, and other factors, exacerbate wildfire risks, and thereby expose project occupants to, pollutant concentrations from a wildfire or the uncontrolled spread of a wildfire?				\boxtimes	1, 2, 3, 6,8a	
c)	Require the installation or maintenance of associated infrastructure (such as roads, fuel breaks, emergency water sources, power lines or other utilities) that may exacerbate fire risk or that may result in temporary or ongoing impacts to the environment?					1, 2, 4, 5, 6, 17h	
d)	Expose people or structures to significant risks, including downslope or downstream flooding or landslides, as a result of runoff, post-fire slope instability, or drainage changes?					1, 3, 4, 5, 10, 17c, 17e, 17g, 17p, 17t	

SETTING: There are no forest lands or woodlands within either the existing or the proposed AIA boundaries.

DISCUSSION: Approval of the proposed Project will not have potential wildfire impacts. The proposed AIA boundary will not promote development or other activities that would impact wildfire-prone areas.

MITIGATION: None required.

U. MANDATORY FINDING OF SIGNIFICANCE							
		IMPACT SOURC					
		<u>Potentially</u> <u>Significant</u> <u>Impact</u>	Less Than Significant with Mitigation Incorporated	<u>Less Than</u> <u>Significant</u> <u>Impact</u>	<u>No Impact</u>		
a) Have the potential to substantially degrade the qua environment, substantially reduce the habitat of a f wildlife species, cause a fish or wildlife population t below self-sustaining levels, threaten to eliminate a animal community, substantially reduce the number restrict the range of a rare or endangered plant or a eliminate important examples of the major periods California history or prehistory?	ish or o drop ı plant or ır or animal or					1 to 54	
b) Have impacts that are individually limited, but cum considerable ("Cumulatively considerable" means incremental effects of an individual project are con when viewed in connection with the effects of past the effects of other current projects, and the effects probable future projects)?	that the siderable projects,					1 to 54	
c) Have environmental effects, which will cause subs adverse effects on human beings, either directly or indirectly?					\square	1 to 54	

DISCUSSION:

a) **No Impact.** The proposal is a change in the location of a demarcation line that designates what is, and what is not, within the San José International Airport (SJC) Airport Influence Area (AIA) for purposes of defining applicability of the SJC ALUCP and the requirement that cities and the county submit any proposed land use plans or zoning or building regulations to the ALUC for ALUCP consistency determinations. The proposed Project, including the AIA boundary realignment, does not have the potential to degrade the quality of the environment, substantially reduce the habitat of a fish or wildlife species, cause a fish or wildlife population to drop below self-sustaining levels, threaten to eliminate a plant or animal community, substantially reduce the number, or restrict the range of a rare or endangered plant or animal or eliminate important examples of the major periods of California history or prehistory.

b) **No Impact.** The proposed Project will not have a cumulatively considerable environmental impact. As discussed in the analyses provided in this Initial Study, the proposed Project was found to have no significant adverse environmental impacts. The negligible effects of the proposed Project are not cumulatively considerable when viewed in context of the past, current, and / or probable future projects.

c) **No Impact.** As described in various sections above, the proposed Project would not have environmental effects that would cause substantial adverse effects to human beings, either directly or indirectly. To the contrary, the proposed project would adjust the AIA boundary to reflect the updated Airport Master Plan and is for the purpose of reducing adverse safety and noise effects on humans.

APPENDIX A

REVISED SAN JOSÉ INTERNATIONAL AIRPORT COMPREHENSIVE LAND USE PLAN

AIRPORT LAND USE COMPATIBILITY PLAN SANTA CLARA COUNTY

NORMAN Y. MINETA SAN JOSE INTERNATIONAL AIRPORT

DRAFT

Adopted by SANTA CLARA COUNTY AIRPORT LAND USE COMMISSION San Jose, California May 25, 2011

Amended 12/29/2023

i

Prepared by Walter B. Windus, PE Aviation Consultant 12681 Saratoga Creek Dr. Saratoga, California (408) 255-1917 ACKNOWLEDGEMENTS

The author gratefully acknowledges the review, comments and recommendations provided by Bob Sturdivant, Ron Blake and Arthur Knopf in the development of this CLUP. The assistance of San Jose International Airport (Cary Greene), the County of Santa Clara Planning Staff (Mark Connolly) and the City of San Jose are also acknowledged with thanks and appreciation.

TABLE OF CONTENTS

1	INT	RODUCTION AND BACKGROUND1
	$ \begin{array}{c cccccccccccccccccccccccccccccccc$	PURPOSE AND SCOPE 1 LEGAL AUTHORITY 1 BACKGROUND AND HISTORY 2 CONTENTS OF THE AIRPORT LAND USE COMPATIBILITY PLAN 2 ECHNICAL REFERENCE DOCUMENT 2
2	<u>SAN</u>	JOSE INTERNATIONAL AIRPORT AND ENVIRONS 1
	<u>2.1</u> <u>A</u>	AIRPORT ROLE
	2.2.1 2.2.2 2.3 2.3 2.3.1 2.3.2	Future Airport Facilities 5 AVIATION ACTIVITY 5 Based Aircraft 9
<u>3</u>	LAN	D USE COMPATIBILITY GUIDELINES
2		<u>b ose com a fibiliti i ocibilitites</u>
	<u>3.2</u> I	
	3.3.3	
	<u>3.3.4</u>	
	<u>3.3.5</u>	
	<u>3.3.6</u> 3.3.7	
	<u>3.3.8</u>	
		HEIGHT RESTRICTION AREA
	3.4.1	
	3.4.2	
	3.4.3	
	<u>3.4.4</u>	
	<u>3.4.5</u>	
	3.4.6	
	3.4.7	SAFETY RESTRICTION AREA

	<u>3.5.1</u>	Runway Protection Zones	15
	3.5.2	Turning Sector Defined	16
	3.5.3	Inner Safety Zone	
	3.5.4	Turning Safety Zone	18
	3.5.5	Outer Safety Zone	18
	3.5.6	Sideline Safety Zone	
	3.5.7	Traffic Pattern Zone	19
	<u>3.6 OVE</u>	RFLIGHT RESTRICTION AREA	19
		PORT INFLUENCE AREA	19
<u>4</u>	LAND U	I <u>SE COMPATIBILITY POLICIES</u>	21
		<u>D USE PLANNING ISSUES</u>	
	<u>4.2</u> <u>JURI</u>	SDICTIONAL RESPONSIBILITIES	21
	4.2.1	Santa Clara County Airport Land Use Commission	
	4.2.2	Affected Local Agencies	23
	4.2.3	Airport Owner/Operator Responsibilities	
	<u>4.3</u> <u>CON</u>	IPATIBILITY POLICIES	
	<u>4.3.1</u>	General Compatibility	
	<u>4.3.2</u>	Noise Compatibility	25
	<u>4.3.3</u>	Height Compatibility	25
	<u>4.3.4</u>	Tall Structure Compatibility	28
	<u>4.3.5</u>	Safety Compatibility	28
	<u>4.3.6</u>	Overflight	31
	<u>4.3.7</u>	Reconstruction	31
	<u>4.3.8</u>	Modification	32
	<u>4.3.9</u>	Infill	32
<u>5</u>	IMPLE	MENTATION	1
	<u>5.1</u> <u>CON</u>	SISTENCY WITH LOCAL PLANS AND ZONING	1
	<u>5.2</u> <u>LAN</u>	D USE DESIGNATIONS	
	<u>5.2.1</u>	Airport Overlay Zones	
	<u>5.2.2</u>	Avigation Easements	
	<u>5.2.3</u>	Buyer Awareness Measures	
	<u>5.2.4</u>	Methods of Calculating Density and Building Occupancy	4
<u>6</u>	BIBLIO	<u>GRAPHY</u>	1
<u>7</u>	<u>APPENI</u>	<u>DIX A</u>	1
<u>8</u>	APPENI	DIX B	1
<u>9</u>	<u>APPENI</u>	<u>DIX C</u>	2
			_
<u>10</u>	APPENI	<u>DIX D</u>	3

LIST OF TABLES

Table 2 - 1 Aviation Activity Forecasts	
Table 3 - 1 Airport Configuration and Runway Use	
Table 3 - 2 Annual Aircraft Operations	
Table 3 - 3 FAR Part 77 Dimensions	
Table 4 - 1 Noise Compatibility Policies	
Table 4 - 2 Safety Zone Compatibility Policies	
Table 4 - 2 - Safety Zone Compatibility Folloles	

LIST OF FIGURES

Figure 1 Location Map
Figure 2 Airport Layout Plan
Figure 3a Typical Aircraft Flight Tracks (Northwest Operations)
Figure 3b Typical Aircraft Flight Tracks (Southeast Operations) 2-7
Figure 4a General Plan Land Use - City of San Jose2-11
Figure 4b General Plan Land Use - City of Santa Clara2-12
Figure 5 2027 Aircraft Noise Contours
Figure 6 FAR Part 77 Surfaces
Figure 7 Airport Safety Zones17
Figure 8 Airport Influence Area

Section 1

INTRODUCTION AND BACKGROUND

PURPOSE AND SCOPE

This Airport Land Use Compatibility Plan (ALUCP) is intended to safeguard the general welfare of the inhabitants within the vicinity of Norman Y. Mineta San Jose International Airport (also referred to as San Jose International Airport or the "Airport" throughout this report) and the aircraft occupants. This ALUCP is also intended to ensure that surrounding new land uses do not affect the Airport's continued operation.

Specifically, the ALUCP seeks to protect the public from the adverse effects of aircraft noise, to ensure that people and facilities are not concentrated in areas susceptible to aircraft accidents, and to ensure that no structures or activities adversely affect navigable airspace. The implementation of this ALUCP is intended to prevent future incompatible development from encroaching on the Airport and to allow for its development in accordance with the current airport master plan.

The aviation activity forecast for the Airport was updated in 2022 to reflect the existing aviation activity and provide at least a 20-year forecast of activity. The updated aviation activity forecast formed the basis for preparation of 2037 aircraft noise contours. The Airport Master Plan (AMP) and updated aviation activity forecast and available aircraft noise contours formed the basis for preparation of this ALUCP.

LEGAL AUTHORITY

The Public Utilities Code of the State of California, Sections 21670 et seq. authorizes each county to establish an Airport Land Use Commission (ALUC) and defines its range of responsibilities, duties and powers. The Santa Clara County Airport Land Use Commission is composed of 7 members, two appointed by the Santa Clara County Board of Supervisors, two appointed by the Santa Clara County City Selection Committee, two appointed by a committee composed of the Aviation Director of San Jose International Airport and the Director of the County Roads and Airports Department and one appointed at large by the ALUC.

Section 21675 requires the ALUC to formulate and maintain an Airport Land Use Compatibility Plan (ALUCP) for the area surrounding each public-use airport within Santa Clara County. An ALUCP may also be developed for a military airport at the discretion of the ALUC. The County has four public-use airports, San Jose International, Palo Alto Airport, Reid-Hillview Airport and San Martin Airport, and one federally owned airport used by the military, NASA and others, Moffett Federal Airfield. San Jose International Airport is defined as an Air Carrier Airport (as opposed to a General Aviation Airport) due to the type of aircraft that use this airport. Section 21675 also specifies that:

(a) Each commission shall formulate an airport land use compatibility plan that will provide for the orderly growth of each public airport and the area surrounding the airport within the jurisdiction of the commission, and will safeguard the general welfare of the inhabitants within the vicinity of the airport and the public in general. The commission's airport land use compatibility plan shall include and shall be based on a long-range master plan or an airport layout plan, as determined by the Division of Aeronautics of the Department of Transportation, that reflects the anticipated growth of the airport during at least the next 20 years. In formulating an airport land use compatibility plan, the commission may develop height restrictions on buildings, specify use of land, and determine building standards, including soundproofing adjacent to airports, within the airport influence area. The airport land use compatibility plan shall be reviewed as often as necessary in order to accomplish its purposes, but shall not be amended more than once in any calendar year.

BACKGROUND AND HISTORY

Legislation passed by the State of California in 1967 mandated the creation of an Airport Land Use Commission in each county that had an airport served by a scheduled airline or operated for use by the general public. In conformance with this legislation the Planning Policy Committee, an existing decision-making body with representation from the 15 cities and the County, was designated to be the Airport Land Use Commission (ALUC) for Santa Clara County by the Board of Supervisors and the City Selection Committee of the Cities Association of Santa Clara County. After certification by the California Secretary of State, the Airport Land Use Commission officially came into existence in Santa Clara County in January of 1971. Their first land use policy plan was adopted on June 28, 1973. The 1973 policy plan (the land use plan preceding this Airport Land Use Compatibility Plan) was amended in 1974 and 1991, and last adopted by the ALUC in September 1992.

CONTENTS OF THE AIRPORT LAND USE COMPATIBILITY PLAN

The Airport Land Use Compatibility Plan contains several major elements:

- The existing and planned-for facilities at the Airport that are relevant to preparing the ALUCP;
- Appropriate noise, height, and safety policies and land use compatibility standards;
- Specific findings of compatibility or incompatibility with respect to existing land uses, proposed land uses, or existing zoning; and
- Specific actions that need to be taken to make the County of Santa Clara and the cities' General Plans, Specific Plans, Master Plans and/or Zoning Ordinances consistent with the Airport Land Use Compatibility Plan.

The ALUCP establishes an airport land use planning area, referred to as the Airport Influence Area (AIA), which sets the boundaries for application of ALUC Policies;. The ALUCP contains the relevant policies for land use compatibility and specific findings of compatibility or incompatibility of land uses within the AIA. Of particular interest to the ALUC are areas "not already devoted to incompatible uses" and, more specifically, undeveloped lands within the AIA. The planning effort is focused on identifying these lands because the policies and standards of the plan are intended to address the compatibility of future development in these areas.

The ALUCP is not intended to define allowable land use for a specific parcel of land, although the plan establishes development standards or restrictions that may limit or prohibit certain types of uses and structures on a parcel. The ALUCP is not retroactive with respect to existing incompatible land uses, but discusses actions to be taken when expansion, replacement or other significant changes are made to incompatible land uses.

TECHNICAL REFERENCE DOCUMENT

A separate Technical Reference Library is being maintained by the County of Santa Clara. The Technical Reference Library will contain the major reference documents associated with the land use compatibility planning criteria in this ALUCP. The documents will be available for review at Santa Clara County Planning Office.

Section 2

SAN JOSE INTERNATIONAL AIRPORT AND ENVIRONS

AIRPORT ROLE

Norman Y. Mineta San Jose International Airport is geographically located in northern Santa Clara County, at the northwestern boundary of the City of San Jose. The Airport is located on 1050 acres of land, at an elevation of 62 feet above mean sea level (at the FAA Airport Reference Point). The Airport is owned by the City of San Jose and surrounded by the cities of San Jose and Santa Clara. The location of the Airport with respect to nearby communities and other airports is illustrated on Figure 1.

San Jose International Airport (the Airport) is the only Air Carrier airport in Santa Clara County. Air Carrier aviation is defined as scheduled commercial passenger flights and includes scheduled airfreight flights. San Jose International Airport has a full range of aircraft parking/storage facilities, aircraft fueling facilities and aircraft support operations, commonly known as Fixed Base Operators (FBOs). FBO activities include flight training, aircraft maintenance and repair, and aircraft engine overhaul facilities. The airfield has undergone a significant expansion in recent years, both in the runways and in the west side facilities, where there has been significant FBO facility expansion to accommodate corporate aircraft. The Airport passenger terminal area is now undergoing an expansion to accommodate the anticipated increase in passenger traffic. This has made this airport very attractive as a destination for passengers and corporate aircraft visiting northern Santa Clara Valley.

San Jose International Airport is classified as a Medium Hub Airport based on the number of annual passenger enplanements. Medium Hub airports are those that account for between 0.25 and 1 percent of total U.S. enplanements. The Role of the Airport as listed in the latest publication of the Federal Aviation Administration's (FAA) *National Plan of Integrated Airport Systems* (NPIAS) (2023-2027), is described as a Primary Commercial Service airport. This describes the level of service that the airport currently provides to the community and is anticipated to provide to the community at the end of the five-year FAA planning period. This designation also represents funding categories for the distribution of Federal aid.

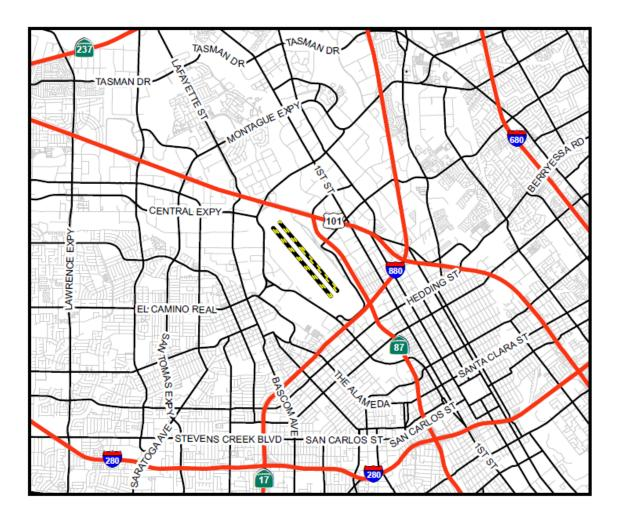
In 2020, passenger volume at the airport was the 5th busiest in CA and 40th busiest in U.S., cargo volume was the 10^{th} busiest in CA and 74^{th} busiest in U.S., and total aircraft operations volume (including General Aviation) was the 8th busiest in CA and 58th busiest in U.S.

Reid-Hillview Airport is the nearest airport to San Jose International Airport, located 6 miles east. Reid-Hillview Airport is a general aviation airport owned and operated by the County of Santa Clara. Other airports in the vicinity are Moffett Federal Airfield located 7 miles to the northwest, Palo Alto Airport located 12 miles northwest; San Carlos airport located 20 miles northwest and San Martin Airport located 26 miles southeast. San Francisco International Airport and Metropolitan Oakland International Airport, 30 miles northwest, are the closest Air Carrier airports to San Jose International Airport.

AIRPORT LAYOUT PLAN

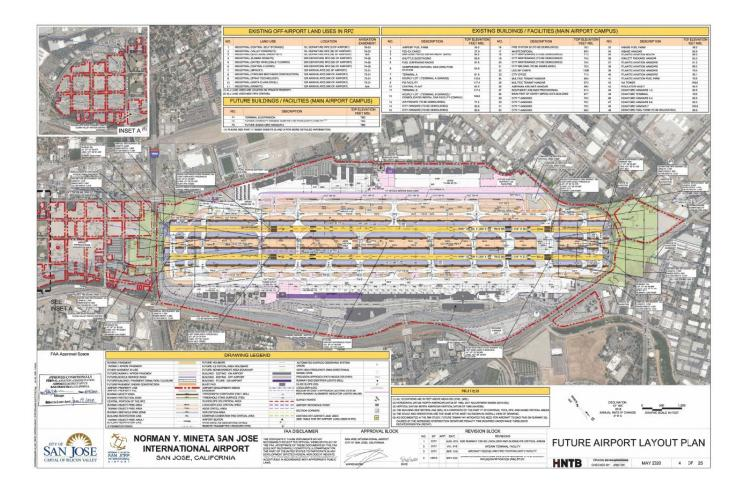
The most recent San Jose International Airport, Airport Layout Plan (ALP) approved by the Federal Aviation Administration (FAA), illustrated on Figure 2, delineates the layout of existing Airport facilities as of May 2020. The ALP is updated as needed to reflect changes in the airport's physical and operational environment. The FAA-approved ALP is used by the FAA for Airport Improvement Program (AIP) grant funds for eligible construction and development projects. AIP grant funds are dispersed on the basis of a priority based on activity levels. Selected data about the existing Airport facilities and information about its planned development are presented in the following paragraphs.

Figure 1 Location Map



San Jose International Airport Location Map

Figure 2 Airport Layout Plan



Existing Airport Facilities

The existing airfield consists of two parallel runways, Runway 30R-12L and Runway 30L-12R. Runways 30R-12L and 30L-12R have grooved concrete surfaces 11,000 feet long by 150 feet wide and high intensity runway lights, and Precision Approach Path Indicators at both ends of the runways. There are displaced thresholds at both ends of both runways; 2537 feet for Runway 30R, 1308 feet for Runway 12L, 2537 feet for Runway 30L and 1297 feet for Runway 12R. The existing maximum gross weight for aircraft using the runways is as follows:

Aircraft Maximum Gross Weight

<u>Runway</u>	Single-wheel	Dual-wheel	Dual-Tandem-wheel	Double-Dual-Tandem-Wheel
30R-12L	220,000 lbs.	250,000 lbs.	605,000 lbs.	
30L-12R	220,000 lbs.	250,000 lbs.	605,000 lbs.	875,000 lbs.

Federal Aviation Regulations (FAR) Part 77, *Objects Affecting Navigable Airspace*, defines imaginary surfaces that are used to identify obstructions to air navigation. The following tabular data shows the FAR Part 77 approach slopes, compared with existing obstacle/obstruction-controlled approach slopes and other information relative to the controlling obstacle/obstructions based on the latest FAA Form 5010-1, Airport Master Record, for San Jose International Airport.

Controlling Obstacle/Obstruction:							
		Loca		nway Threshol			
Extended Runway Centerline							
			Actual		Height		
	Runway		Slope at		Above		
Runway	End	FAR Part	Runway	Type of	Runway End		
No.	Elevation	77 Slope	End*	Obstruction	(feet)	Location	
						1435 ft along and 550	
30R	61	34:1	23:1	Tree	54	ft right of the extended	
						runway centerline	
						1441 ft along and 580 ft	
12L	38	34:1	38:1	Pole	32	right of the extended	
						runway centerline	
						230 ft along and 170 ft	
30L	62	50:1	2:1	Fence	14	right of the extended	
						runway centerline	
						580 ft along and 480 ft	
12R	38	50:1	13:1	Pole	29	right of the extended	
						runway centerline	

Source: FAA Form 5010, 2/23/2023 * NOTE: All runways meet their FAR Part 77 slope requirements to the runway thresholds.

The FAA establishes Runway Protection Zones off each runway end to enhance the safety of aircraft operations and the protection of people and property on the ground. The following defines the size of the Runway Protection Zones for each runway.

Runway No.	Runway Approach Type	Length (feet)	Inner Width (feet)	Outer Width (feet)
30R-12L	Nonprecision	1,700	1,000	1,510
30L-12R	Precision	2,500	1,000	1,750

Caltrans requires that the airport sponsor have adequate property interest in the Runway Protection Zones (RPZs) as a condition of receiving certain grants. Portions of the Runway Protection Zone for Runway 12L and Runway 12R are outside the Airport boundary but are on state owned property and/or have avigation easements.

Access to the passenger terminal area on the east side of the Airport is from Coleman Avenue off Interstate 880 on the south, Airport Boulevard from the east or Highway 87 on the northwest. Access to the General Aviation facilities is on the west side of the airport from Coleman Avenue. All General Aviation aircraft basing areas are located on the west side of the Airport. There are 25 aircraft tiedown spaces, 46 hangars and approximately 90 unmarked FBO tiedown spaces at the Airport. Airport facilities include a FAA control tower, an ARFF fire station, a fuel farm, a rotating beacon, a lighted windsock and a segmented circle.

Future Airport Facilities

Most of the airfield improvement projects identified in the June 2007 Airport Master Plan (AMP) Update have been completed or are in progress. The April 2020 AMP Update identifies several taxiway improvement projects remaining, and several additional runway and taxiway improvement projects to comply with the FAA Runway Incursion Mitigation (RIM) Program. Future projects include various roadway improvements, new public short term parking garage and long term parking garage, and additional passenger Terminal B expansion. Additional General Aviation development is planned for the west side of the airport with obsolete buildings being removed and replaced by new FBO facilities. A number of Aviation Support Projects have been identified for future construction, such as expanded fuel storage facilities, relocated airline maintenance/storage facilities and relocated airport maintenance facilities.

AVIATION ACTIVITY

The noise impact of an airport is a direct result of the number of aircraft operations at that airport and the types of those aircraft. Given this information, and some other factors such as flight tracks and the distribution of flight operations throughout the day and night, computer models can generate a representation of the noise contours around an airport. The generalized flight tracks for the airport are shown in Figure 3. The noise contours created by the computer model reflect the data provided to the program. Thus the activity data, both current and forecasted, needs to be as accurate as possible.

The aviation activity data is taken from the FAA Form 5010 reports for 2023, and from the *San Jose International Airport Master Plan Update* adopted April 28, 2020. The April 2020 AMP Update provides forecasts of aircraft operations at the Airport for the year 2037,.

As the ALUCP is a 20-year planning document, the existing base year (2022) aviation activity was reviewed and updated aviation activity forecasts were prepared through the year 2037. A summary of the existing and forecast aviation activity is presented in Table 2-1 and discussed in the following paragraphs.

Figure 3a Typical Aircraft Flight Tracks (Northwest Operations)

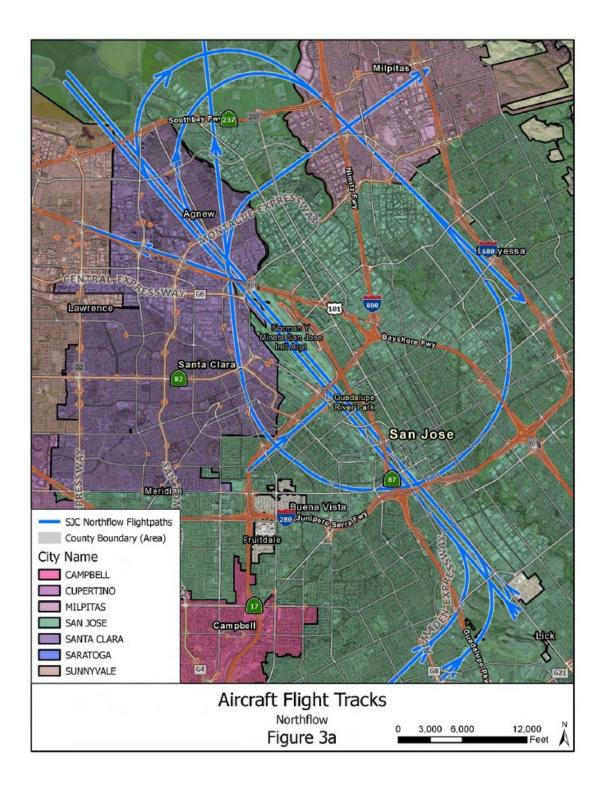


Figure 3b Typical Aircraft Flight Tracks (Southeast Operations)

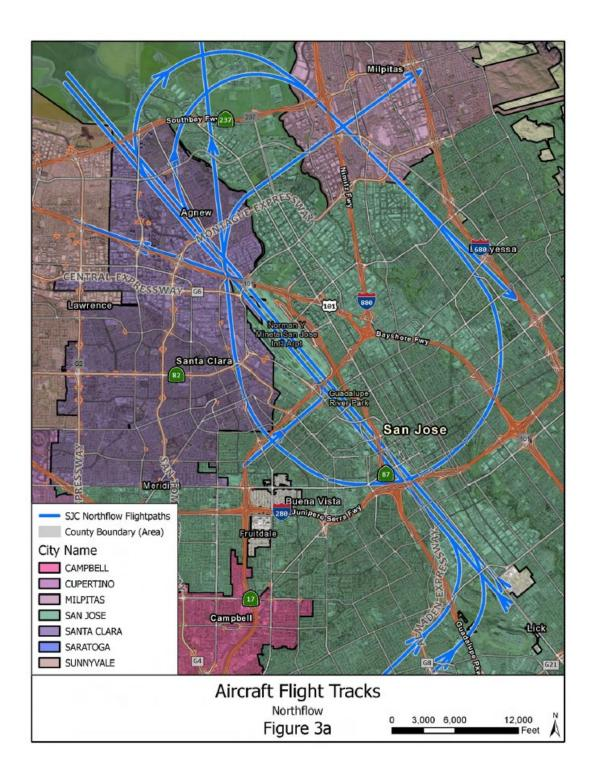


Table 2 - 1

UPDATED AVIATION ACTIVITY FORECASTS

San Jose International Airport

2022 - 2037

	Base Year(Actual)*		Forecast			
	2022	2018	2022	2027	2032	2037
BASED AIRCRAFT		2010				
Single-engine – piston	66		63	58	54	51
Multi-engine – piston	17		10	9	9	8
Turboprop			10	11	12	12
Jet	53		56	67	75	85
Helicopter	6		5	6	7	8
Other	0		0	0	0	0
Total based aircraft	142		144	151	157	164
AIRCRAFT OPERATIONS						
Air Carrier	116,738	135,541	148,126	160,639	173,295	185,880
General Aviation	20.505	40.100	17.000	16.105	44.004	10 (70
-Itinerant	30,587	49,183	47,803	46,425	44,894	43,670
-Local	5,541	<u>8,910</u>	8,662	<u>8,412</u>	8,134	7,910
Subtotal – General Aviation operations	36,128	58,093	56,465	54,837	53,028	51,580
Air Taxi & Commuter	24,344	1774	a (=	• 10	• 10	
Military	18	247	247	248	249	250
Total operations	177,228	195,655	213,838	215,725	226,572	237,710
OPERATIONS PER BASED AIRCRAFT	1248		1485	1429	1443	1449
Source: San Jose International Airport Master Plan Update, Adopted 4/28/2020), *Airport 2023 FAA 5010 re	port and PP18-2	203 AMPA Final	EIR Table 3.2-2	•	•

Based Aircraft

The AMP forecasts that the number of based General Aviation aircraft at San Jose International will slightly increase from 142 in 2022 to 164 by 2037 as shown in Table 2-1.

Aircraft Operations

The number of annual aircraft operations at San Jose International Airport, as presented in Table 2-1, is forecast to increase from a recorded 177,428 operations in the year 2022 to 356,565 operations by the year 2037. The 237,710 number was taken from the April 2020 San Jose International Airport Master Plan Update. The AMP indicates that the mix of operations will change over time with a greater percentage of operations being conducted by twin-engine, turboprop aircraft and business jets through 2037.

Air Carrier

The number of Air Carrier aircraft operations at the Airport, as presented in Table 2-1, is forecast to increase from 116,738 operations in the year 2022 to 185,880 by the year 2037.

General Aviation

The number of annual General Aviation aircraft operations at San Jose International Airport, as presented in Table 2-1, is forecast to decrease from a recorded 60,472 operations in the year 2022 to 51,580 operations by the year 2037.

Itinerant Operations. Itinerant operations are conducted by aircraft that takeoff from one airport and land at another airport, or the reverse. They include the operations of aircraft based at the Airport and flights of other aircraft to and from the Airport. The itinerant operations at the Airport include aircraft based on the airport used for personal business and recreational activities traveling to other airports.

Itinerant operations are forecast to increase from 90.9 percent of total General Aviation aircraft operations to 99.0 percent of total General Aviation aircraft operations at the Airport over the forecast period and will continue to account for the larger number of General Aviation aircraft operations at the Airport.

Local Operations. Local operations are performed by aircraft operating in the local traffic pattern and aircraft departing for, or arriving from, local practice areas. These are primarily General Aviation operations with a few Military operations, and include training operations by both aircraft based at the Airport and aircraft from other airports in nearby communities. These local operations include flight training, the activities of based aircraft pilots maintaining their landing skills and activities of itinerant aircraft pilots who come to practice landing at an Air Carrier airport.

Local operations are forecast to decrease as a percent of total General Aviation operations from 9.1 percent of total operations to 1.0 percent of total General Aviation operations at the airport.

Air Taxi-Commuter

Air taxi operations include the unscheduled "for hire" operations carrying passengers and cargo to and from the area including any operations by small package carriers. Commuter Airlines operate scheduled passenger flights using aircraft with fewer than 60 seats. Air taxi operations are considered to be general aviation activity and commuter airline operations are considered to be air carrier activity.

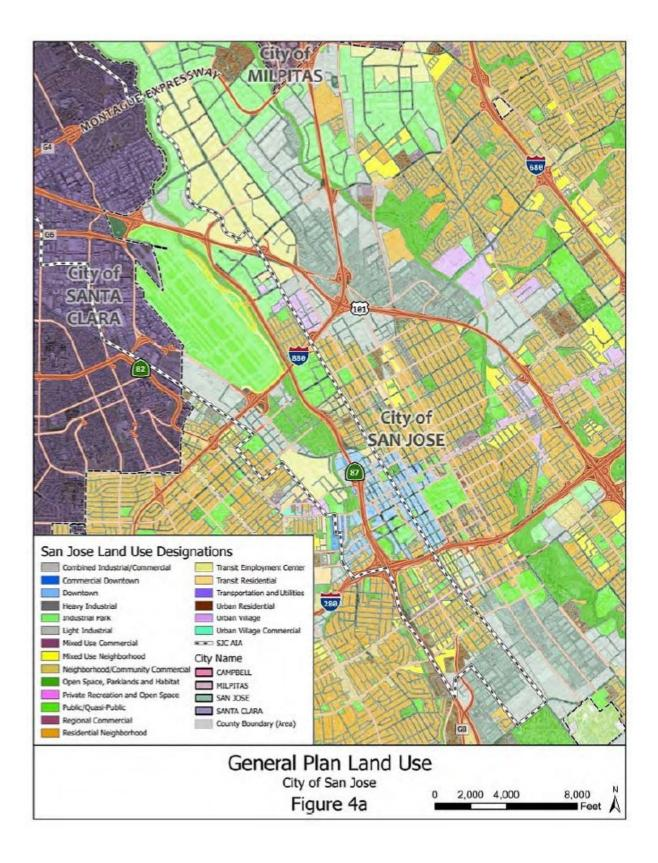
Military

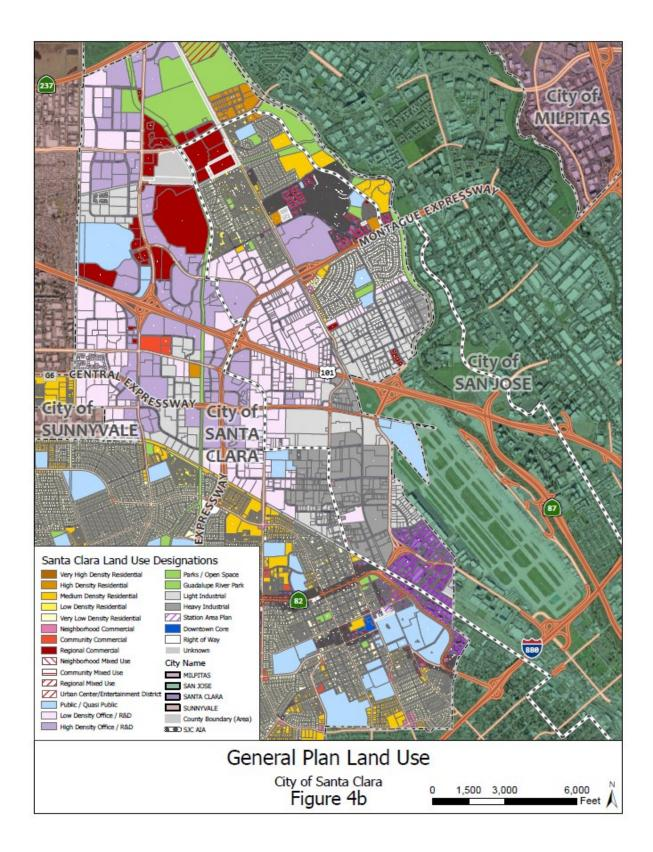
Military operations are forecast to increase from 19 in 2022 to 250 in 2037 in the April 2020 AMP Update. Military operations consist of both fixed-wing and helicopter operations.

AIRPORT ENVIRONS

Figures 4a and 4b present the land use designations within the Airport environs based on the current City of San Jose and the City of Santa Clara General Plans. The predominant land uses in the Airport environs are commercial and residential.

Figure 4a General Plan Land Use - City of San Jose





Section 3

LAND USE COMPATIBILITY GUIDELINES

OVERVIEW

Land use compatibility policies and standards are based on community values, sound technical knowledge, and acceptable analytical methods. These policies and compatibility criteria form the basis for evaluating existing land use compatibility and provide the foundation for the Santa Clara County Airport Land Use Commission (ALUC) policies. These standards focus on the three areas of ALUC responsibility including aircraft noise, the control of objects in navigable airspace, and the safety of persons on the ground and in aircraft. These compatibility criteria are contained in relevant State and Federal statutes and regulations and are discussed in this section.

Federal, State and other local agencies have developed and published guidelines for airport land use compatibility planning. Unfortunately, no civilian or military authority has established regulations or statutes that specify a single methodology for mitigating the incompatibilities between an airport and its environs, nor have such incompatibilities been adequately defined. The enabling legislation for the Santa Clara County Airport Land Use Commission offers some guidance while directing the Commission to provide for the orderly growth of the airports and the areas surrounding the airports, and to safeguard the general welfare of the inhabitants within the vicinity of the airports and the public in general. The legislation further enables the Commission to develop height restrictions on structures, to specify the use of land, to determine building standards, including noise insulation, and to assist local agencies in ensuring compatible land uses in the vicinity of the airports to the extent that the land in the vicinity of the airports is not already devoted to incompatible uses. The Commission is also empowered to coordinate planning at the State, regional and local levels so as to provide for the orderly development of air transportation, while at the same time protecting the public health, safety, and welfare.

LAND USE COMPATIBILITY CRITERIA

The principal source for airport land use compatibility planning is the October 2011 California Airport Land Use Planning Handbook (2011 Handbook) published by the California Department of Transportation, Division of Aeronautics (Caltrans). The 2011 Handbook provides guidelines for formulating compatibility criteria and policies for preparing Airport Land Use Compatibility Plans (ALUCPs). Noise and safety compatibility concepts and issues are presented, and copies of relevant legislation and examples of mitigation measures, such as model noise and avigation easements are included. The 2011 Handbook is available for review at http://www.dot.ca.gov/hq/planning/aeronaut/htmlfile/landuse.html and at the Santa Clara County Planning Department office. Note that a local agency is not precluded from establishing land use policies and guidelines that are more restrictive than those described in this ALUCP.

NOISE RESTRICTION AREA

Airport noise affects many communities. At certain levels, airport noise can interfere with sleep, conversation, or relaxation. It also may disrupt school and work activities. At even higher levels, airport noise may make outdoor activities impossible and may begin to raise health concerns with respect to hearing loss and stress-related problems. However, hearing damage from airport noise may not be a problem for nearby neighbors because noise levels are simply not of sufficient intensity to cause such damage. An exception to this is the exposure a ground crew member receives during the handling of a jet aircraft. Similarly, medical studies are inconclusive on a cause-and-effect relationship for non-auditory health concerns near airport. A more general conclusion is that noise may have an additive effect for some people with anxieties, ulcers, and tension illness.

The amount of annoyance that aircraft noise creates among people living and working in the vicinity of an airport varies on an individual basis. Studies show that a certain percentage of people will continue to be annoyed by aircraft noise at any given noise level, regardless of how low that aircraft noise level may be.

The contemporary technical rationale for assessing effects ("impacts") of transportation noise on communities rests in large part on a purely descriptive dosage-effect relationship of the sort first synthesized by Schultz [J. Acoust. Soc. Am. **64**, 377–405 (1978)]. Although U.S. federal adoption of an annoyance-based rationale for regulatory policy has made this approach a familiar one, it is only one of several historical perspectives, and not necessarily the most useful for all purposes. Reviewed by the U.S. Federal Interagency Committee on Noise (FICON 1992) a number of years ago, the accuracy and precision of estimates of the prevalence of a consequential degree of noise-induced annoyance yielded by functions of noise exposure leave much to be desired.

While the "Schultz Curves" have been commonly used as the measure of annoyance for aviation generated noise, a recent study by the FAA entitled *Neighborhood Environmental Study (2022)* observed that a significantly higher percentage of people are identified as being highly annoyed by aircraft noise. Thus the reliance on the Schultz Curves likely underestimates the effect of aviation noise on the impacted community.

All levels of government share responsibility for addressing the airport noise issue. The Federal government establishes noise standards for aircraft as published in Federal Aviation Regulations (FAR) Part 36, *Noise Standards: Aircraft Type and Airworthiness Certification*, and conducts research on noise abatement techniques and noise compatibility. The preparation of a special airport noise study under the provisions of FAR Part 150, *Airport Noise Compatibility Planning*, provides technical assistance to the airport operator in planning and implementing a noise compatibility program. The State of California also prescribes noise standards for all airports as defined in Title 21, *Airport Noise Standards*, of the California Code of Regulations, and sets noise insulation standards for residential structures as defined in Title 24, *California Building Standards Code*, of the California Building Standards Commission. The airport operator may develop airport noise control programs and enact operational restrictions to control and reduce noise levels in the community. Finally, local governments have the responsibility to limit the exposure of the population to excessive airport noise levels through the land use planning and zoning process.

The City of San Jose has recognized that a higher noise level exists around the Airport and in their Downtown Core Area, defined as the area south of Julian St, west of Fourth St, north of Highway 280 and east of Highway 87, due to aircraft overflights, the level of commercial activities and vehicular traffic in that area. Therefore the City tolerates a higher level of aircraft noise in that area.

Airport Noise Descriptors

To adequately address the airport noise issue, local governments need a standard way to measure and describe airport noise and establish land use compatibility guidelines. The City of San Jose uses DNL as the measure of noise. The County of Santa Clara has identified DNL and CNEL as being equivalent measures of noise. Relative to aviation, it is common to use the Community Noise Equivalent Level (CNEL) for determining land use compatibility in the community environment.

The Community Noise Equivalent Level (CNEL) descriptor is a method of averaging single-event noise levels over a typical 24-hour day and applying penalties to noise events occurring during the evening (7 p.m. to 10 p.m.) and night (10 p.m. to 7 a.m.) hours. CNEL is usually defined in terms of average annual conditions, so that the CNEL measured on a given day may be either less than or greater than the annual average.

The State of California uses the CNEL descriptor to describe land use compatibility with respect to aircraft noise exposures. CNEL is the noise descriptor standard defined in Title 21 of the California Code of Regulations, *Airport Noise Standards*, and the standard specified for evaluation of exterior and interior noise impacts in Title 24 of the California Building Standards Commission, *California Building Standards Code*. The CNEL is identified as one of two noise descriptors used in the preparation of a noise element of a general plan according to guidelines established by the Office of Noise Control, California Department of Health Services (now documented as *General Plan Guidelines, Appendix A*).

The Federal Aviation Administration (FAA) recognizes the CNEL as essentially equivalent to the Yearly Day-Night Average Sound Level (DNL), which is the basis for FAA recommendations for

land use compatibility with respect to aircraft noise described in FAR Part 150, Airport Noise Compatibility Planning.

The decibel (dB) is the unit of measurement for the magnitude of a sound. A decibel is equal to the logarithm of the ratio of the intensity of the sound to the intensity of an arbitrarily chosen standard sound, specifically a sound just barely audible to an unimpaired human ear (e.g., 55, 60, 65, 70 and 75 dB).

Land Use Compatibility Standards – California

Land use compatibility guidelines for airport noise are included in the 2011 Handbook. Amendments to the law enacted in October 1994 mandate the use of these guidelines in the preparation of airport land use plans. These guidelines were originally developed in 1983 after considering State Office of Noise Control (ONC), FAA, and U.S. Department of Housing and Urban Development (HUD) guidelines together with a review of available airport land use plans. Existing Federal and State laws were reviewed as part of the updated 2011 Handbook. The State ONC criteria established the 55 dB CNEL as a residential threshold value to distinguish normally acceptable from conditionally acceptable situations.

The Caltrans guidelines for land use compatibility standards extend below the Federal 65 dB CNEL, as the Federal threshold does not sufficiently explain the annoyance area surrounding airports. The frequency of operations from some airports, the change in traffic patterns due to weather, visibility of aircraft at low altitudes and typically lower background noise levels around many airports are all believed to create a heightened awareness of aviation activity and potential for annoyance outside of the 65 dB CNEL contour.

At and above the 60 dB CNEL level, the California Building Code, Section 1208A.8.3 requires an acoustical analysis of proposed residential structures, other than detached single-family dwellings, to achieve an indoor noise level of 45 dB CNEL.

The noise attenuating properties of existing types of construction were considered in setting state standards. Typical wood frame construction with drywall interiors provides noise reduction of between 15 and 20 dB. Thus, residential units exposed to outdoors noise in the range between 60 and 65 dB CNEL can be attenuated to achieve the 45 dB CNEL level indoors when built using normal standards of construction.

The 2002 Handbook (see Appendix B herein) urges ALUCs to be conservative when establishing noise contours.

Land Use Compatibility Standards - Santa Clara County

In the *Safety and Noise Element* of the Santa Clara County General Plan, 1995-2010, page P-5 the County identified 55 dB DNL as the normally acceptable standard for residential uses. Above 55 dB DNL, residential uses are cautionary, however the noise exposure is great enough to be of some concern.

Land Use Compatibility Standards – City of San Jose

The Land Use Compatibility Guidelines for Community Noise in the *Environmental Leadership Chapter* of the San Jose 2040 General Plan, ch 6, page 55 et seq, Goal ED-1.1, specifies a maximum interior noise quality level limit of 45 DNL and a long-range maximum exterior noise quality level of 55 DNL (equilivent to CNEL) for schools, hospitals, libraries and auditoriums, and a maximum exterior noise level limit of 60 DNL for residences, hotels, motels, retail and business areas, parks and playgrounds. Specified land uses in areas above these exterior noise levels are permitted after an acoustical analysis of the amount of attenuation necessary to maintain an indoor level of DNL <=45. A Leq value of Leq(30) is used for the evaluation of school impact by the airport. Exterior noise guidelines are shown in ch 3, page 40, Table EC-1 for various types of land uses. Outdoor activity areas are permitted if they are designed and constructed to limit the noise levels to 60 DNL or less.

The San Jose 2040 General Plan recommends a maximum exterior noise level of 55 DNL for Public/Quasi-Public uses which include schools, hospitals, libraries and auditoriums and 60 DNL for residential uses and most institutial land uses. Additionally, the San Jose 2040 General Plan noise policies acknowledge the pre-existing noise context of the Airport.

Specifically, noise goals EC-1.10, EC-1.11 and EC-1.12 on page 42 in the General Plan state:

San Jose 2040 General Plan Noise Goal EC-1.10 : "Monitor

San Jose Federal legislative and administrative activity pertaining to aircraft noise for new possibilities for noise-reducing modifications to aircraft engines beyond existing Stage 3 requirements. Encourage the use of quieter aircraft at the San José International Airport.

San Jose 2040 General Plan Noise Goal EC-1.11 : "Require safe and compatible land uses within the Mineta International Airport noise zone (defined by the 65 CNEL contour as set forth in State law) and encourage aircraft operating procedures that minimize noise "

San Jose 2040 General Plan Noise Goal EC-1.12 : "Encourage the Federal Aviation Administration to enforce current cruise altitudes that minimize the impact of aircraft noise on land use "

The San Jose 2040 General Plan also contains several policies relating to airports, specifically the following:

San Jose 2040 General Plan Transportation policy TR-14.1: "Foster compatible land uses within the identified Airport Influence Area overlays for Mineta San José International and Reid-Hillview airports."

San Jose 2040 General Plan Transportation policy TR-14.2: "Regulate development in the vicinity of airports in accordance with Federal Aviation Administration regulations to maintain the airspace required for the safe operation of these facilities and avoid potential hazards to navigation."

San Jose 2040 General Plan Transportation policy TR-14.3: "For development in the Airport Influence Area overlays, ensure that land uses and development are consistent with the height, safety and noise policies identified in the Santa Clara County Airport Land Use Commission (ALUC) comprehensive land use plans for Mineta San José International and ReidHillview airports, or find, by a two-thirds vote of the governing body, that the proposed action is consistent with the purposes of Article 3.5 of Chapter 4 of the State Aeronautics Act, Public Utilities Code Section 21670 et seq."

San Jose 2040 General Plan Transportation policy TR-14.4: "Require avigation and "no build" easement dedications, setting forth maximum 6 elevation limits as well as for acceptance of noise or other aircraft related effects, as needed, as a condition of approval of development in the vicinity of airports."

Land Use Compatibility Standards – City of Santa Clara

The City of Santa Clara 2010 – 2035 General Plan, Appendix 14, PG 8.14-4, Table 8.14-1, indicates that for Residential and Public Educational facilities, an exterior noise level GREATER THAN 58 dB CNEL "Require design & insulation to reduce noise levels." Above 73 dB CNEL, "Avoid land use except when entirely indoors and an interior noise level of 45 Ldn can be maintained." (CNEL and Ldn are considered equivalent.) Noise Policy 5.10.6-P7 says: " Implement measures to reduce interior noise levels and restrict outdoor activities in areas subject to aircraft noise in order to make Office/Research and Development uses compatible with the Norman Y. Mineta International Airport land uses within the Norman Y. Mineta International Airport Noise Restriction Area." Policy 5.10.6-P9 says: "Work with the City of San José Norman Y. Mineta International Airport to implement mitigation from aircraft noise to the fullest extent possible

Paragraph 8.14.4 says in part: "The City uses the official Santa Clara County ALUC Referral Boundary (65 dB CNEL) Map as a basis of referring proposed projects to the Airport Land Use Commission (ALUC). This is consistent with noise restrictions in the California Administrative Code,

Title 21, Subchapter 6 "Noise Standards." Local plans, policy actions or development activities that affect areas within the ALUC boundary need approval, or a finding of overriding consideration, prior to the issuance of local permits."

San Jose International Airport Noise Contours

An analysis of annual aircraft operations and related noise levels for San Jose International Airport was made to prepare CNEL noise exposure maps for this ALUCP using SJC forecast aircraft operations based on the updated runway configuration.

The ALUC's mission is "to protect public health, safety, and welfare by ensuring the orderly expansion of airports and the adoption of land use measures that minimize the public's exposure to excessive noise and safety hazards within areas around public airports." (Pub. Util. Code § 21670(a)(2).) Aircraft operational assumptions for calculating the airport noise curves were based on the 2037 operations forecast of 237,710 as outlined in the Environmental Impact Report prepared by the City of San Jose for the Airport Master Plan update ("SJC 2020 EIR") (Table 3.2-1), increased by 50%. The rationale for the 50% increase is explained below.

- 1. Since land use decisions cannot be easily undone after development has been permitted, it is prudent, when significant doubts are present, for the ALUC to be more protective to avoid the potential harms that it is charged with minimizing. This is best achieved by using the most recent data.
- 2. Details of the forecast used in the master plan can be found in the SJC 2020 EIR, Appendix C *Airport Master Plan Demand Forecast Update*, dated June 2, 2017. By April 2020, when the San Jose City Council approved the update to the Airport Master Plan, three more years of airport data had become available (2017-2019). Year-over-year growth of operations for those years was 12%, 11%, and 19% respectively a total of 49% growth during a period for which 9.3% growth would have been expected using the growth rate required for 2016 actuals to reach the 2022 forecast found in Table 10 of Appendix C.
- 3. The fact that actual operations greatly exceeded the forecast at the very start of the forecast period invites examination of the forecast methodology. Appendix C indicates that the forecast for passenger operations is grounded in the forecast for passenger demand and that domestic passenger demand (the vast majority of passenger demand at SJC) was forecasted using a formula derived from a regression analysis of historical data from 1990-2014. It is worth noting that embedded within this 24-year period is a 12-year period during which operations fell 58% (Compound Annual Growth Rate (CAGR) -7.0%)³. Over the 24-year period considered, total passengers grew at 1.4% CAGR. While the prediction formula should not be confused with the data inputs to that formula (mainly forecasts for regional income, average air fares and the U.S. unemployment rate), the ALUC is mindful of the possibility that a formula for predicting growth that is derived from a regression over a long period of modest net growth might understate growth during periods when growth is more robust.
- 4. The COVID pandemic was in its infancy when the San Jose City Council adopted the master plan update in April 2020, which clouded the growth forecast. Actual data shows that 2022 airport operations were 98.9% of the value forecasted for 2022 in 2017, despite the demand suppressed by the pandemic.
- 5. The CAGR of operations from 2012-2022 the most recent decade for which annual data is available was 3.2%. This is almost double the 1.67% CAGR forecasted for the 2018-2037 planning period in the master plan update. Again, this growth occurred despite the demand suppressed by the pandemic.

³ The period was 2000-2012. Historical data for operations from 2002-2016 can be found in SJC 2020 EIR Appendix C Table C.15. Data for 2000 and 2001 can be found on the SJC web site: "Draft Technical Memorandum – Summary of Updated Aviation Activity Forecasts", Kimley Horn Associates, June 1, 2017, https://www.flysanjose.com/sites/default/files/improvement/RIMstudy-Task3.2-TechMemo.pdf. Data since 2016 can be found at https://www.flysanjose.com/airport-activity.

Increasing the number of operations expected in 2037 by 50% has the following implications:

- The 356,565 operations the ALUC has assumed for 2037 represents 3.1% CAGR in operations from 2019 levels. (2019 was the last full year for which data was available when the update to the Master Plan was adopted.) The ALUC believes this level of demand is consistent with the airport's current capacity, even without the expansion planned for SJC.
- This 3.1% CAGR is less than the 3.2% CAGR seen during the decade 2012-2022, which included the pandemic.
- It is reasonable to assume that operations might increase rapidly for the next few years, as demand suppressed by the pandemic recovers. If operations were to reach 2019 levels by the end of 2025, the ALUC's forecast would be met if SJC operations were to experience 4.6% CAGR during the remainder of the planning period. This is below the 5.9% CAGR of operations for the 2010s and below the 6.8% CAGR of passengers for the 1990s (Operations data for the 1990s was not found in the sources cited.)

The noise curves upon which the revised AIA are based were developed using the same noise modeling data developed by BridgeNet International (2019) referenced in the 2020 AMP update, but with airport operations increased by 50%. These assumptions are summarized in Tables 3-1 and 3-2. Single-engine piston aircraft were assumed for 100 percent of the local operations but will be insignificant by 2037.

The FAA's Neighborhood Environmental Survey (NES) provides additional reasons for caution when drawing airport noise contours for land use planning purposes. In perhaps the most comprehensive and rigorous study of community response to airplane noise done in the US for almost 50 years, the NES estimated that 60.1%-70.9% of residents within the 65 dB DNL noise contour were 'highly annoyed' by airplane noise at the time of the survey in 2016. This is a stark contrast with the former 12.3% estimate for highly annoyed people within the 65 dB DNL noise contour, which was adopted by the FAA in the 1970s and reaffirmed in 1992. Noise contours based on more protective assumptions provide some cushion for members of the community affected by ALUC decisions that are consistent with NES findings and with the ALUC's charter.

The Federal Aviation Administration's (FAA) Aviation Environmental Design Tool (AEDT) Version 2d was used to prepare CNEL noise exposure maps based on the FAA aircraft noise level database and airport operational factors described below. The AEDT software was developed by the FAA and represents the Federally sanctioned and preferred method for analyzing aircraft noise exposure.

Aircraft Operations

Aircraft operational factors that can significantly affect overall noise levels as described by CNEL include the aircraft fleet mix, the number of daily operations and the time of day when aircraft operations occur. Runway use factors also significantly influence CNEL values. Trip length can affect aircraft single-event noise levels. An aircraft that is making a local flight may carry less fuel and fewer passengers than that for a long flight and therefore make less noise on departure. The AEDT software applies corrections to air carrier aircraft takeoff profiles to account for these differences, but makes no corrections to general aviation aircraft takeoff profiles.

As noted above, the number of operations used in the development of the noise contours were based on the BridgeNet International (2019) analysis but increased by 50%. BridgeNet International provided the revised noise contours in their report to the ALUC dated September 27, 2021.

Descriptions of aircraft flight tracks were developed for use in the AEDT through discussions with Airport Management, review of FAA radar flight tracks and review of the assumptions used for previous descriptions of aircraft operations at the Airport. Based on these data, generalized flight tracks were prepared for use in the noise modeling process to describe areas with a concentration of aircraft overflights. It is recognized that variations in flight paths occur at the Airport and that the tracks used for this analysis are a general representation of those flight tracks.

Table 3 - 1

AIRPORT CONFIGURATION AND RUNWAY USE

San Jose International Airport

2027

	A	Airport Confi	guration		
Runway Configuration:	30R-12L 30L-12R				
Field Elevation: (Runway High Po Runway Use:	62 feet MSL Runway 30L/30R – 86% Runway 12R/12L – 14%				
	Temporal Di	stribution of	Runway Operations		
		Percentage			
Aircraft Type	Da 7 a.m. to	o 7 p.m.	Evening 7 p.m. To 10 p.m.	Night 10 p.m. to 7 a.m.	
	2.7	Arrival.		0.10/	
Air Carrier Wide Body	<u> </u>		<u>3.2%</u> 60.6%	0.1% 58.7%	
Air Carrier Narrow Body			15.4%		
Regional Jets	0.7		1.5%	20.6%	
Commuter Prop General Aviation Jet	0.7		10.1%		
General Aviation Prop	16.5		9.2%	<u>9.8%</u> 9.5%	
Military	0.2		0%	9.376	
Total	100		100%	100%	
Total Arrival Operations	71,3		17,156	9,371	
Total Anival Operations	/1,5	Departur	<i>,</i>	9,571	
Air Carrier Wide Body	2.0		7.5%	0.3%	
Air Carrier Narrow Body	45.7		52.1%	65.3%	
Regional Jets	17.9		19.8%	16.1%	
Commuter Prop	0.7		3.1%	0%	
General Aviation Jet	17.1		8.6%	9.6%	
General Aviation Prop			8.9%	8.7%	
Military	0.28		0%	0%	
Total	100		100%	100%	
Total Departure Operations	73,9		12,937	10,918	
Percent of Total Operations	749		16%	10%	
Source: BridgeNet International 2019, Pg	12				

Table 3 - 2

ANNUAL AIRCRAFT OPERATIONS

San Jose International Airport

Aircraft ICAO Code	Assigned AEDT Code	Day	Arrivals Evening	Night	Day	Departure Evening	Night	Total
	1220 201	0.0147	0.2054	0.0176	1.0(2)	1 0005	0.1073	6 2050
A332	A330-301	2.8147	0.2856	0.0476	1.9621 2.1165	1.0805	0.1053	6.2959
A359	A330-343	3.1932	0.0000	0.0000		1.0395	0.0371	6.3863
B744 B763	747400	0.0123	0.0000	0.0000	0.0000	0.0123	0.0000	0.0247
	767300	1.4953	1.4462	0.1622	1.8451	1.2450	0.0116	6.2054
B764	767400	0.0573	0.0249	0.0000	0.0731	0.0000	0.0091	0.1644
B772 B77W	777200 7773ER	0.1233 1.2942	0.0000 0.1927	0.0000	0.0117	0.0939 0.7235	0.0176 0.3049	0.2466 3.0986
B788, B789	7878R	4.5000	0.0000	0.0000	0.5209	1.9262	0.0000	9.0000
A319, A19N, A220	A319-131	27.4258	6.3960	3.5725	27.6867	6.2160	3.4810	74.778
A320, A20N	A320-211	6.5466	1.9512	1.0453	6.3576	1.5689	1.6155	19.0852
A321, A21N	A321-232	18.6456	1.5897	3.1212	20.3609	0.6310	2.0649	46.413
B737	737700	16.1446	4.2623	2.0274	15.9723	4.1091	2.3524	44.868
B738, B739, P8	737800	40.4850	16.2127	5.8699	51.5110	5.7253	5.3330	125.136
B38M	7378MAX	118.8557	35.1039	20.2080	120.4031	25.7234	27.9767	348.270
B752	757PW	0.0082	0.0000	0.0000	0.0000	0.0082	0.0000	0.0164
B752 B753	757300	0.0082	0.0000	0.0000	0.0082	0.0000	0.0000	0.0164
CRJ9	CRJ9-ER	0.0616	0.0000	0.0000	0.0616	0.0000	0.0000	0.1233
E75L, E75S	EMB175	26.4226	5.6846	4.3014	26.8163	5.3943	4.1946	72.813
E190	EMB190	0.0000	0.0699	0.0000	0.0427	0.0000	0.0272	0.1397
DH8D	DHC830	0.2878	0.1521	0.0726	0.2792	0.2357	0.0000	1.0274
GL5T	BD-700-1A11	0.9852	0.1927	0.0963	1.0806	0.0953	0.0978	2.5479
GLEX	BD-700-1A10	3.1685	0.7430	0.1976	3.2966	0.6745	0.1389	8.2192
CL30, CL35, CL60	CL600	7.6950	1.1874	0.5694	8.3018	0.5290	0.6213	18.904
LJ35, LJ40, LJ45, LJ50, LJ55	LEAR35	2.4008	0.3517	0.1661	2.3726	0.3365	0.2094	5.8371
C500	CNA500	0.4501	0.0431	0.0204	0.4567	0.0343	0.0228	1.0274
C510	CNA510	2.6563	0.4484	0.2031	2.8203	0.3051	0.1830	6.6163
C25A, C25B, C25C, C25M	CNA525C	1.0129	0.0585	0.0585	1.0706	0.0597	0.0000	2.2603
C550, E55P	CNA55B	3.9882	0.3689	0.3696	4.1215	0.2142	0.3897	9.4521
C560	CNB560E	0.8567	0.0736	0.0972	0.8431	0.1106	0.0736	2.0547
C56X	CNA560XL	6.8985	0.7782	0.4252	7.0244	0.5025	0.6044	16.233
C650	CIT3	0.2100	0.0000	0.0166	0.2267	0.0000	0.0000	0.4533
C680, C68A	CNA680	3.4631	0.3694	0.1741	3.6381	0.1737	0.1952	8.0135
C750, LJ60, LJ70, LJ75	CIGIOU	0.0000	0.0000	0.0000	0.0000	0.0000	0.0000	0.0000
F2TH, FA50, F900, G280	CNA750	15.8102	2.5544	1.2227	16.4170	1.4636	1.7073	39.1752
EA50	ECLIPSE500	0.5225	0.0000	0.0000	0.3145	0.1065	0.1016	1.0451
E145, E45X	EMB145	4.6121	0.6119	0.3235	4.8040	0.7236	0.0209	11.0959
GLF4	GIV	2.0838	0.4107	0.1762	2.2419	0.2056	0.2243	5.3425
GLF5, FA7X	GV	6.0384	1.2889	0.5007	6.0647	0.9293	0.8343	15.656
GLF6	GVI	2.2715	0.0176	0.0000	2.2260	0.0354	0.0277	4.5781
ASTRA, G150, G200	IA1125	1.2642	0.1740	0.0000	1.3962	0.0423	0.0000	2.8767
BE40, PRM1	MU3001	0.6223	0.0194	0.0777	0.5597	0.0595	0.0999	1.4383
C425, C441	CNA441	0.1939	0.0955	0.0599	0.2627	0.0000	0.0853	0.6973
BE20, BE30, B350, DHC6	DHC6	2.7938	0.3837	0.2398	2.7105	0.3838	0.3118	6.8234
PAY3, PAY4	PA42	0.2054	0.0000	0.0000	0.2054	0.0000	0.0000	0.4108
C208, PC12, TBM8	CNA208	2.3509	0.2851	0.1241	2.4516	0.1355	0.1719	5.5191
BE55, BE58, C310, C421	BEC58P	2.0748	0.2743	0.1758	2.1786	0.2391	0.1260	5.0685
PA30, PA31	PA30	0.0788	0.0112	0.0000	0.0532	0.0000	0.0368	0.1800
BE33, BE35, BE36, C172	CNA172	1.2125	0.1902	0.0768	1.2664	0.1681	0.0448	2.9589
C162, C182	CNA182	0.9272	0.0668	0.0167	0.9259	0.0666	0.0181	2.0214
BL17, C206, C20T	CNA206	1.3631	0.1157	0.0869	1.4791	0.0920	0.0423	3.1791
BE33, BE35, BE36,	GASEPF	1.7390	0.0820	0.1926	1.6025	0.4111	0.0000	4.0274
PA24	GASEPV	4.1530	0.5328	0.2065	4.3235	0.3794	0.1896	9.7848
P28A	PA28	0.2304	0.0000	0.0688	0.2270	0.0165	0.0557	0.5984
SR20, SR22	COMSEP	2.4948	0.3310	0.0508	2.6215	0.1021	0.1532	5.7534
A109, A119, A139	A109	0.1407	0.0241	0.0161	0.1407	0.0241	0.0161	0.3619
B06	B206L	0.0453	0.0000	0.0000	0.0485	0.0137	0.0092	0.1167
B407	B407	0.0485	0.0137	0.0092	0.0453	0.0000	0.0000	0.1167
EC13	EC130	0.4266	0.0494	0.0861	0.4190	0.0445	0.0985	1.1242
R22	R22	0.1457	0.0094	0.0047	0.1457	0.0094	0.0047	0.3194
R44	R44	0.0426	0.0094	0.0047	0.0426	0.0094	0.0047	0.1134
C130	C130	0.1594	0.0000	0.0000	0.1586	0.0000	0.0000	0.3180
F15	F15A	0.0311	0.0000	0.0000	0.0309	0.0000	0.0000	0.0620
F18	F-18	0.0623	0.0000	0.0000	0.0621	0.0000	0.0000	0.1244
P8, P8A	737800	0.1027	0.0000	0.0000	0.1027	0.0000	0.0000	0.2055
S61	S61	0.0855	0.0000	0.0000	0.0855	0.0000	0.0000	0.1711
\$76	\$76	0.0750	0.0000	0.0000	0.0750	0.0000	0.0000	0.1500
5/0								

CNEL Noise Exposure Contours

The Aviation Environmental Design Tool (AEDT) Version 2d was used to prepare CNEL noise exposure contours for the Airport based on the aircraft noise level and operational factors described in the previous sections. As noted above, the BridgeNet International 2019 data was used with a 50%

increase in the number of operations.

User inputs to the AEDT include the following:

- Airport altitude and mean temperature
- Runway configuration
- Aircraft flight track definition
- Aircraft stage length
- Aircraft departure and approach profiles
- Aircraft traffic volume and fleet mix
- Flight track utilization by aircraft types

The AEDT database includes aircraft performance parameters and noise level data for numerous commercial, military and general aviation aircraft classes. When the user specifies a particular aircraft class from the AEDT database, the model automatically provides the necessary inputs concerning aircraft power settings, speed, departure profile, and noise levels. AEDT default values were used for all fixed-wing aircraft types.

After the model had been prepared for the various aircraft classes, AEDT input files were created containing the number of operations by aircraft class, time of day and flight track for annual average day aircraft operations and future operations.

From these data, the AEDT produces lines of equal noise levels, i.e. noise contours. The location of these noise contours become less precise with distance from the runway since aircraft do not follow each flight track exactly as defined in the model. However, they are accurate enough to indicate general areas of likely community response to noise generated by aircraft activity and serve as the basis for land use compatibility determinations.

Impacts on Land Use

The 75, 70 and 65 dB CNEL noise contours based on the ALUC forecast aircraft operations are illustrated on Figure 5 and discussed below.

75 dB CNEL Noise Level

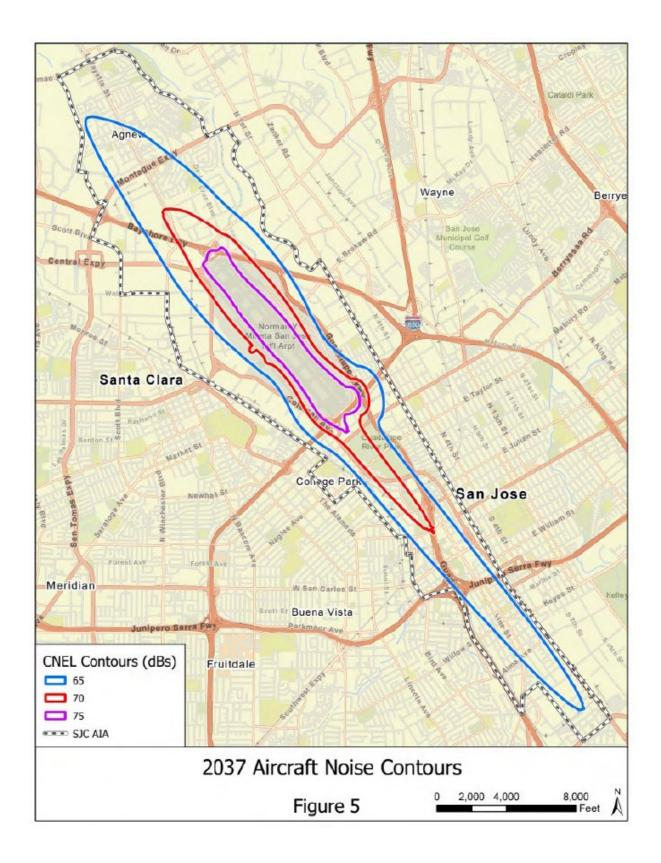
The 75 dB CNEL aircraft noise contour is completely contained within the Airport boundaries or over city or state owned property

70 dB CNEL Noise Level

The 70 dB CNEL aircraft noise contour is shown on Figure 5.

This 65 dB CNEL Noise Level

The boundary of the 65 dB CNEL aircraft noise contour is shown on Figure 5.



HEIGHT RESTRICTION AREA

Airport vicinity height limitations are required to protect the public safety, health, and welfare by ensuring that aircraft can safely fly in the airspace around an airport. This protects both those in the aircraft and those on the ground who could be injured in the event of an aircraft accident. In addition, height limitations are required to protect the operational capability of airports, thus preserving an important part of National and State aviation transportation systems.

Federal Aviation Regulations (FAR) Part 77, *Objects Affecting Navigable Airspace*, establishes imaginary surfaces for airports and runways as a means to identify objects that are obstructions to air navigation. Each surface is defined as a slope ratio or at a certain altitude above the airport elevation.

FAA uses FAR Part 77 obstructions standards as elevations above which structures may constitute a safety hazard. Any penetrations of the FAR Part 77 surface are subject to review on a case-by-case basis by the FAA. The FAA evaluates the penetration based on the <u>published flight patterns for the airport, as they exist at that time</u>. If a safety problem is found to exist, FAA may issue a determination of a hazard to air navigation. FAA does not have the authority to prevent the encroachment, however California law can prevent the encroachment if the FAA has made a determination of a hazard to air navigation. The local jurisdiction can establish and enforce height restrictions.

Another height restriction consideration for air carrier airports is defined in FAR Part 25.121, *Climb: One-engine-inoperative* (OEI). This regulation defines minimum clearance heights extending from the runway liftoff point for an air carrier aircraft having an engine failure as it departs the runway. These aircraft are designed to fly safely with one engine inoperative, but their rate of climb is substantially reduced and obstacles need to be lower than for a normal departure. Different aircraft designs (at their maximum gross weight) and different Air Carriers have different OEI surface requirements. These height limitations may or may not be lower than the FAR Part 77 surfaces, and are generally NOT considered by the FAA in its review of obstructions to air navigation.

The ALUC statutes (PUC 21670) mandate that the airspace above the airport be protected for at least the next 20 years. Thus while higher FAR Part 77 surface penetrations are not found to be a hazard at the time they are evaluated by the FAA, these penetrations may become a hazard in the future due to changes in instrument approach procedures or lower OEI surfaces or lengthened runways. FAA approved penetrations would prevent these new procedures from being put into place for the benefit of airport operations, thus reducing the future utility of the airport.

The dimensions of the imaginary surfaces vary depending on the type of approach to or the OEI departure from a particular runway as illustrated on Figure 6 for the Airport based on the ultimate dimensions shown on the Airport Layout Plan. Precision Instrument-Approach runways generally have larger surfaces and flatter approach slopes than non-precision approach and visual approach runways. Table 3-3 tabulates the imaginary surfaces described below.

Primary Surface

The Primary Surface is a surface longitudinally centered along a runway, and extending 200 feet beyond the end of each runway. For Runways 30L-12R and 30R-12L the width of the Primary Surface is 1,000 feet.

Approach Surface

A surface longitudinally centered on the extended runway centerline, extending outward and upward from each end of the primary surface. An Approach Surface is applied to each end of each runway based upon the type of approach available or planned for that runway end. The inner edge of the Approach Surface is the same width as the Primary Surface for that runway. The Approach Surface dimensions are described in Table 3-3.

Transitional Surface

A surface extending outward and upward from the sides of the Primary Surface and from the sides of the Approach Surfaces at a slope of 7 to 1.

Horizontal Surface

A horizontal plane 150 feet above the established airport elevation (the highest point of an airport's usable landing area measured in feet above mean sea level), the perimeter of which is constructed by swinging arcs 10,000 feet out for Runways 30R-12L and 30L-12R, from the center of each end of the Primary Surface of each runway and connecting the arcs with tangent lines.

Conical Surface

A surface extending outward and upward from the periphery of the Horizontal Surface at a slope of 20 to 1 for a horizontal distance of 4,000 feet.

One Engine Inoperative (OEI) Surfaces

A surface extending outward and upward from a runway used for departures by Air Carrier aircraft. This surface provides obstruction clearance for a multi-engine aircraft having an engine failure on takeoff. The parameters for this surface are defined in Federal Aviation Regulations (FAR) Part 25.121.

Summary

Where imaginary surfaces overlap, such as in the case where the Approach Surface penetrates and continues upward and outward from the Horizontal Surface, the lowest surface is used to determine whether or not an object would be an obstruction to air navigation.

Any proposed new construction or expansion of existing structures that would penetrate any of the FAR Part 77 imaginary surfaces of the Airport is considered an incompatible land use, unless either the FAA has determined that the proposed structure does not constitute a hazard to air navigation or the Caltrans Aeronautics Program has issued a permit allowing construction of the proposed structure. The FAA has established minimum standards for the determination of hazards or obstructions to aviation. The FAA permits local agencies such as the ALUC to establish more restrictive criteria for determining if the height of a structure creates a safety hazard to air navigation does not limit the ALUC from determining that a project may be inconsistent under the policies of this ALUCP.

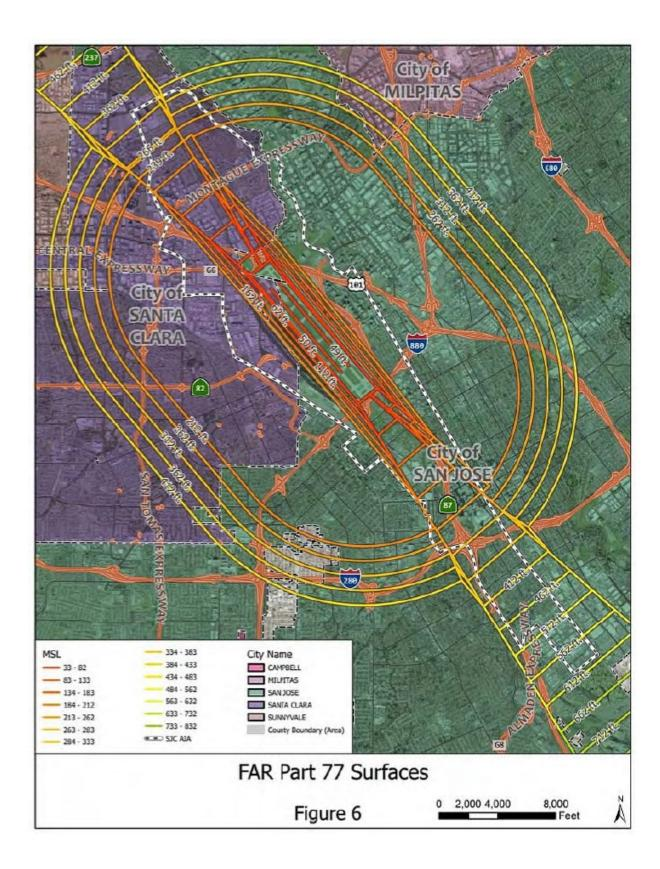


Table 3 - 3

FAR PART 77 DIMENSIONS

San Jose International Airport

Runway

	30L	12R	<u>30R</u>	12L
Runway Type	Precisio	Precision	Nonprec	Nonpreci
Primary Surface Length (feet)	11,400	11,400	11,400	11,400
Width (feet)	1000	1000	1000	1000
Approach Surface				
Slope	50:1*	50:1*	34:1	34:1
Length (feet)	10,000*	10,000*	10,000	10,000
Inner Width	1000	1000	1000	1000
Outer Width	16,000	16,000	4,000	4,000
Transitional Surfaces Slope	7:1	7:1	7:1	7:1
Horizontal Surface				
End Radius (feet)	10,000	10,000	10,000	10,000
Elevation (feet MSL)	212	212	212	212
Conical Surface				
Slope	20:1	20:1	20:1	20:1
Width (feet)	4,000	4,000	4,000	4,000

* Slope is 50:1 for 10,000 feet then 40:1 for an additional 40,000 feet

Source: Federal Aviation Regulations, Part 77

SAFETY RESTRICTION AREA

Safety of people on the ground and in the air and the protection of property from airport-related hazards are among the responsibilities of the Airport Land Use Commission. The 2011 Handbook presents guidelines for the establishment of airport safety areas in addition to those established by the FAA.

Airport safety zones are established to minimize the number of people exposed to potential aircraft accidents in the vicinity of the Airport by imposing density and use limitations within these zones. Figure 7 illustrates the airport safety zones for Runways 30R-12Land 30L-12R at the Airport. The safety zones are related to runway length and expected use. The safety zones shown in Figure 7 are based on a runway length of 11,000 feet for Runways 30R-12L and 30L-12R. Aircraft flight tracks are shown on Figure 3.

In addition, the survivability of aircraft occupants in the event of an emergency landing has been shown to increase significantly if the aircraft is able to reach the ground under control of the pilot. As a result, open area requirements are established for the safety zones in addition to density and use requirements.

Exposure to potential aircraft accidents diminishes with distance from the airport runways. The safety zones shown below are in descending order of exposure to potential aircraft accidents, with the Runway Protection Zone (RPZ) having the highest exposure followed by the Inner Safety Zone (ISZ), Turning Safety Zone (TSZ), Outer Safety Zone (OSZ) and Sideline Safety Zone (SSZ), with the Traffic Pattern Zone (TPZ) having the lowest level of exposure.

At airports with displaced runway thresholds, a choice exists to use either the runway threshold or the end of pavement to determine the location of the safety zones. This ALUCP uses the runway threshold as adopted by the Airport and the FAA for positioning the FAA RPZs, as depicted on the FAA approved Airport Layout Plan, as the basis for positioning the ALUC safety zones. Thus both RPZs are based on the runway thresholds and the ALUC safety zones are positioned accordingly.

The safety zones defined for the Airport are a composite based on the 2011 Handbook guidelines. The safety zones for the two longer runways are based on the diagram for a Large Air Carrier Airport. Safety zones are exclusive in their coverage, and do not overlay each other. Thus land in the RPZ is only in the RPZ, and is not also in the ISZ or TSZ. The order of precedence is, from highest to lowest: RPZ, ISZ, TSZ, OSZ, SSZ and TPZ. If a development project spans more than one safety zone, each part of the project must meet the requirements for the safety zone in which the land for that portion of the project is located. Thus a single building that extends over two safety zones may have differing height and density-of-use requirements for the two parts of the same physical structure. The following safety zones apply to San Jose International Airport based on guidelines provided in the 2011 Handbook:

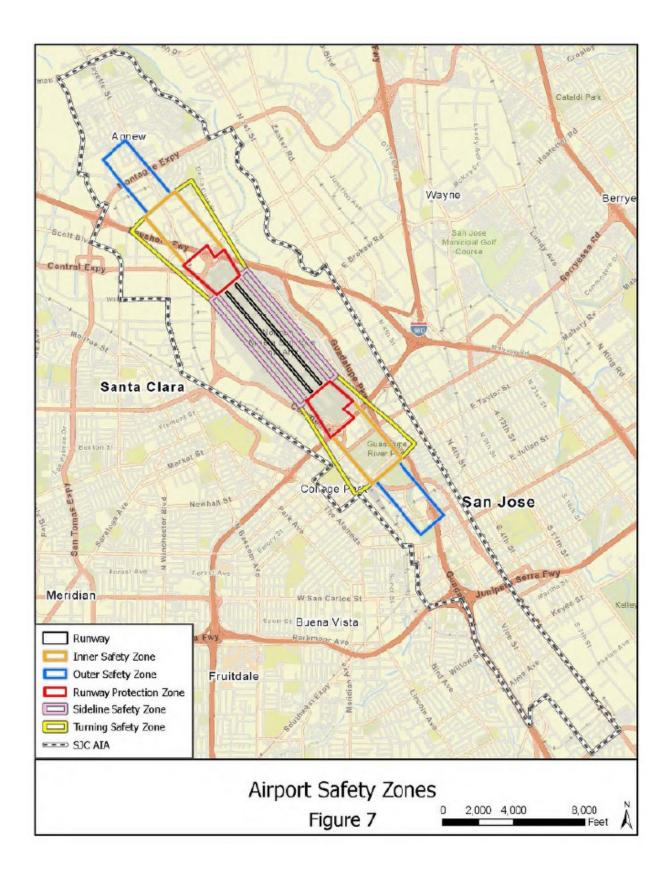
Runway Protection Zones

The function of the Runway Protection Zone (RPZ) is to enhance the protection of people and property on the ground and aircraft occupants. RPZs should be clear of all objects, structures and activities. At this airport the RPZ as adopted by the airport and the FAA, begins 200 feet out from the runway's displaced landing thresholds (not the pavement ends). It is a trapezoidal area centered on the extended runway centerline. The size is related to the expected aircraft use and the visibility minimums for that particular runway.

- The RPZs for Runway 30L and Runway 12R are 2,500 feet long with an inner width of 1,000 feet and an outer width of 1,750 feet.
- The RPZs for Runway 30R and Runway 12L are 1,700 feet long with an inner width of 1,000 feet and an outer width of 1,510 feet.

Turning Sector Defined

Some of the safety zones are bounded by a geometric feature defined as a "Turning Sector". These features are constructed as follows:



Runways 30L-12R and 30R-12L Turning Sectors

Each runway end has a sector, which is bounded on the inside by the extended runway centerline. The radius of these sectors is 12667 ft, with the center point located 6667 ft along the runway centerline from the outer end of the primary surface, towards the opposite end of the runway. The arc for the sector is swung to the side opposite from the other runway. The interior angle of the sector is 8.53 degrees from the extended runway centerline.

The Turning Sector is defined as the outside bounds of the feature constructed above. There is one Turning Sector for each end of each of the runways.

Inner Safety Zone

The Inner Safety Zone (ISZ) is located within the Turning Sector boundary described above. The ISZ represents the approach and departure corridors that have the second highest level of exposure to potential aircraft accidents. The ISZ is centered on the runway centerline and extends from the outer edge of the Runway Protection Zone to the outer edge of the Turning Sector boundary. The length of the runway determines the dimensions.

- The ISZ for Runway 30L, 30R, 12L and 12R is an area 1,500 feet wide, centered on the runway centerline, contained within the Turning Sector. The total length of the RPZ and the ISZ is 6,000 feet.
- The Inner Safety Zone excludes the RPZ, the Turning Safety Zone and the Primary Surface.

Turning Safety Zone

The Turning Safety Zone (TSZ) represents the approach and departure areas that have the third highest level of exposure to potential aircraft accidents. The Turning Safety Zones are defined below.

- The TSZs for Runways 30R, 30L, 12R, and 12L are the areas inside the Turning Sector that do not include the RPZ or the ISZ.
- The Turning Safety Zone areas do not include the RPZ or the ISZ.

Outer Safety Zone

The Outer Safety Zone (OSZ) is a rectangular area centered on the extended runway centerline starting at the outer end of the ISZ and extending away from the runway end. The length of the runway determines the dimensions.

• The OSZ for each end of Runways 30L, 30R, 12L and 12R is a rectangular area 1,000 feet wide and 4,000 feet long centered on the extended runway centerline, starting at the outer edge of the ISZ and extending away from the runway threshold.

Sideline Safety Zone

The Sideline Safety Zone (SSZ) is an area along the length of the outside of the Primary Surface intersecting the Turning Safety Zone. Aircraft do not normally over fly this area, except aircraft losing directional control on takeoff (especially twin-engine aircraft).

- The SSZ for runways 30L, 30R, 12L and 12R are 500 feet wide and extend along the runway Primary Surface to intercept the Turning Sector boundaries.
- The SSZ excludes the area of the primary surface.

Traffic Pattern Zone

The Traffic Pattern Zone (TPZ) is that portion of the airport area routinely overflown by aircraft operating in the airport traffic pattern. The potential for aircraft accidents is relatively low and the need for land use restrictions is minimal. The TPZ excludes all other zones described above.

- The area outside any of the Runway Protection Zones, Inner Safety Zones, Sideline Safety Zones and Outer Safety Zones and inside this boundary and inside the Airport Influence Area is defined as the Traffic Pattern Zone for this runway.
- The Traffic Pattern Zone for this airport is defined as that portion of the Airport Influence Area outside the Runway Protection Zones, Inner Safety Zones, Traffic Pattern Zones, Sideline Safety Zones and Outer Safety Zones.

OVERFLIGHT RESTRICTION AREA

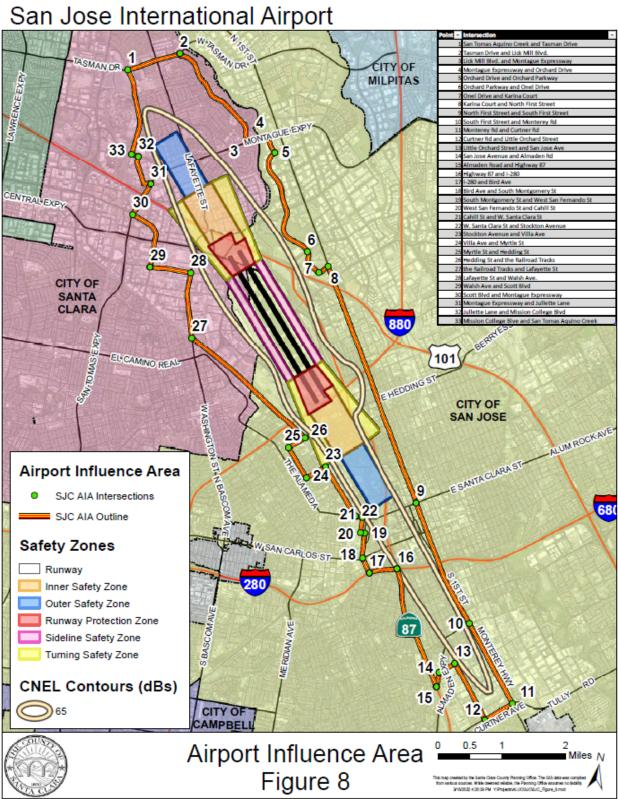
All areas within the Airport Influence Area (AIA) should be regarded as potentially subject to aircraft overflights. Although sensitivity to aircraft overflights will vary from one person to another, overflight sensitivity is particularly important within residential land uses and certain agricultural uses (open-air turkey farming, etc.).

AIRPORT INFLUENCE AREA

The Airport Influence Area (AIA) is a composite of the areas surrounding the Airport that are affected by noise, height, and safety considerations. The AIA is defined as a feature-based boundary around the Airport within which all actions, regulations and permits must be evaluated by local agencies to determine how the Airport's Airport Land Use Compatibility Plan policies may impact the proposed project. This evaluation is to determine that the project meets the conditions specified for height restrictions, and noise and safety protection to the public. [A.B. 332 (Stats. 2003) codified in Public Utilities Code 21674.7 (b)].

The Airport Influence Area for San Jose International Airport (Figure 8) is defined as the area bounded by San Tomas Aquino Creek at Tasman Dr to Lick Mill Blvd to Montague Expressway to Orchard Dr to Orchard Parkway to Onel Dr to Karina Ct to N 1st St to S 1st St to Monterey Rd to Curtner Rd to Little Orchard St to San Jose Ave to Almaden Rd to Highway 87 to I-280 to Bird Ave to S Montgomery St to W San Fernando St to Cahill St to W Santa Clara St to Stockton Ave to Villa Ave to Myrtle St to Hedding St to the Railroad tracks to Lafayette St to Walsh Ave to Scott Blvd to Montague Expressway to Jullette Lane to Mission College Blvd to San Tomas Aquino Creek to Tasman Dr. In addition, for structures (including antennas) with a height of 500 feet or greater above ground level, the AIA is defined as the entire county, but only policies T-1 and T-2 shall apply.

The compatibility of land uses within the AIA should be preserved to the maximum extent feasible with particular emphasis on the preservation of existing agricultural and open space uses. The conversion of land from existing or planned agricultural, industrial, or commercial use to residential uses should be the subject of careful consideration of the potential impacts of aircraft overflights.



Section 4

LAND USE COMPATIBILITY POLICIES

LAND USE PLANNING ISSUES

The land use planning criteria for the individual land use planning issues applicable to the Airport are discussed in Section 3.0. Figure 8 shows the Airport Influence Area (AIA), which encompasses the land use planning categories for noise and safety. The Santa Clara County Airport Land Use Commission (ALUC) and the Airport Land Use Compatibility Plan (ALUCP) for the Airport address policies based on the following criteria:

- Noise Restriction Area. The Noise Restriction Area is defined as the 65 dB CNEL contour (see Figure 5), inside which an acoustical analysis is required by the local agency with land use jurisdiction demonstrating how low-density, single-family, multi-family and mobile home dwelling units and schools have been designed to meet an interior noise level of 45 dB CNEL.
- Height Restriction Area. The Height Restriction Area is to protect the airspace around the Airport. The Horizontal Surface is 150 feet above the Airport elevations, the perimeter of which is constructed by swinging arcs out from the ends of the Primary Surface. The radius of the arc is 10,000 feet for this airport. The Conical Surface extends outward and upward from the periphery of the Horizontal Surface at a slope of 20 to 1 for a horizontal distance of 4,000 feet. The Height Restriction Area is defined as the lowest of the Approach Surfaces plus the Transitional Surfaces plus the Horizontal Surface plus the Conical Surface plus the One Engine Inoperative surfaces and is defined in section 3.4 and presented on Figure 6.
- Safety Restriction Area. The Safety Restriction Area is to provide land use safety with respect to people and property on the ground and the occupants of aircraft. The safety zones applicable to the Airport are defined in Section 3.5 and presented on Figure 7.
- **Overflight Restriction Area.** The Overflight Restriction Area is a composite of the areas surrounding the Airport that are areas affected by noise, height, and safety considerations. All areas within the AIA (Figure 8) should be regarded as potentially subject to aircraft overflights as discussed in Section 3.6.

JURISDICTIONAL RESPONSIBILITIES

The policies set forth in this section contain criteria intended to prevent future conflicts between airport operations and surrounding land uses. Implementation of these criteria requires action by the local jurisdictions that have control over the land uses in the Airport Influence Area (AIA) presented on Figure 8.

The jurisdictional responsibilities for implementation of the ALUCP are described below. In addition, actions that are available to the local jurisdictions are also presented.

Implementation of the ALUCP will be the responsibility of the County of Santa Clara and the City of San Jose and the City of Santa Clara for those areas within the AIA under their jurisdiction. Note that Policies T-1 and T-2 extend countywide. The Santa Clara County Airport Land Use Commission (ALUC) will provide policy direction, advice, and technical assistance to the County and the Cities of San Jose and Santa Clara as needed to facilitate implementation of the ALUCP.

Santa Clara County Airport Land Use Commission

The Santa Clara County Airport Land Use Commission shall:

• Adopt the airport land use policies and the AIA boundary maps. The ALUCP and its planning boundary maps shall, upon adoption, be subject to annual review by the ALUC and be updated as required.

Amendments to the ALUCP document are limited to no more than once per calendar year.

• Review the General Plan and applicable Specific Plans for the County of Santa Clara and the Cities of San Jose and Santa Clara to determine if such plans and regulations are consistent with the policies of this ALUCP.

Until the ALUC has determined that the General Plans and Specific Plans of the County and cities are consistent, or until the County or associated city has overridden the ALUC's determination, all actions, regulations and permits within the AIA shall be referred to the ALUC for a consistency determination.

• Review all proposed amendments to the General Plans, Specific Plans, and zoning and building regulations that may affect land use in the AIA.

The ALUC shall determine if the proposed amendments are consistent or inconsistent with this ALUCP.

• Review changes to the Airport Master Plan or Airport Layout Plan or modifications to the aircraft flight tracks, new aircraft noise contours, or any other development that would alter the land use compatibility issues addressed in Section 3.0.

The ALUC shall determine if the ALUCP is consistent with the changes or if the ALUCP requires an amendment.

- Review the plans, regulations and other actions where there is a conflict with ALUC plans and policies. A review of land use issues within the AIA relating to ALUC policies may be requested by any member of the ALUC, or by the owner/operator of the Airport.
- Coordinate off-airport land use planning efforts of the cities within the county, the County of Santa Clara and Federal and State agencies concerned with airport land use.
- Gather and disseminate information relating to airport land use and aircraft noise, height and safety factors that may affect land use.

Review of Development Projects

Once the ALUC has determined that a local jurisdiction's General Plan and applicable Specific Plans are consistent with the ALUCP (or the local jurisdiction has overruled the ALUC and made the required findings of consistency with the purposes stated in Public Utilities Code section 21670, et al), to the extent that these are not mandated referrals, the ALUC encourages the local jurisdictions to submit referrals to the ALUC for the following proposed developments:

- Any project that requires use of the Infill policies or Reconstruction policy R-3 in order to be deemed consistent or inconsistent with this ALUCP.
- Proposed residential development, including land divisions, consisting of five or more dwelling units or parcels within the AIA.
- Major infrastructure development or improvements (e.g., water, sewer, roads) that would promote urban development within the AIA.
- Proposed land acquisition by any entity for the purpose of developing a school, hospital, nursing home, library, outdoor theater, or other high-density or low-mobility uses within the AIA.
- Any proposal anywhere in the County for construction or alteration of a structure (including antennas) higher than 200 feet above ground level, to verify compliance with FAR 77.13 and ALUC policies.

- Any proposed land use action by city or County planning agencies involving a question of compatibility with the Airport's activities. For example, creation of a landfill within the AIA would generally meet all height and density requirements, however the tendency of landfills to attract bird activity may create a safety hazard for airport operations.
- Any project within the AIA that is voluntarily referred to the ALUC for review by the local agency.

Project Submittals

When review of a land use development proposal is required under this ALUCP, the referring agency shall provide the following information to the ALUC in addition to the information required by the city or County:

- A map, drawn to an appropriate scale, showing the relationship of the project to the Airport's boundaries and runways, airport safety zones, airport noise contours and the FAA Part 77 Surfaces for the airport.
- A detailed site plan showing ground elevations, location of structures, open spaces and the heights of structures and landscaping.
- A description of permitted or proposed land uses and restrictions on the uses.
- An indication of the potential or proposed number of dwelling units per acre for residential uses.
- The maximum number of people potentially occupying the total site or portions of the site at any one time.
- Any project submitted for airport land use compatibility review for reasons of height-limit issues shall include a copy of the Federal Aviation Administration's evaluation and reply to proponent's notification to the FAA using FAA Form 7460-1, *Notice of Proposed Construction or Alteration*.

Review Process

The proposed actions referred to in Section 4.2.1.1 shall be referred to the ALUC at the earliest possible time but no later than the time allowed in the applicable statutes and regulations, in order that the ALUC's findings may be considered by the local agency prior to finalizing the proposed action.

The ALUC must find a proposal either 1) consistent with the ALUCP or 2) inconsistent with the ALUCP. Additionally, the ALUC can provide recommendations for changes that would enhance the project's compatibility with the ALUCP or the ALUC can state under which conditions the proposal would be consistent.

The ALUC must take action on a request for a consistency determination within 60 days of the referral being deemed complete by ALUC Staff. If the proponent desires to request a delay in determination, the proponent must withdraw the project from consideration and reapply at a later date. If the determination is not made within 60 days (or as extended by proponent's request), the proposal shall be considered consistent with the ALUCP.

The ALUC may, at the request of the local jurisdiction or interested party, provide an interpretation of any of the policies found in this ALUCP.

Affected Local Agencies

To bring their General Plan and Specific Plans into conformity with this ALUCP, the ALUC recommends that the affected agencies consider the following:

• Adopt the ALUC policies and the AIA boundary maps.

- Incorporate the adopted ALUC policies, boundary maps, and land use recommendations into the local agency's General and/or Specific Plan and Zoning Ordinances.
- Provide ongoing review of land uses within the AIA to ensure that land use changes are compatible with ALUC policies and plans. The affected local agency shall work closely with ALUC staff to establish and carry out review coordination with the ALUC.
- Incorporate the AIA boundary maps into the local agency's geographic information system (GIS).

Overrule Notification Process

The affected local agencies shall:

- Notify the ALUC at least 45 days in advance, of their intent to overrule any ALUC nonconsistency determination including a copy of their proposed decision and specific findings.
- Notify the ALUC if and when the local agency overrules any ALUC non-consistency determinations.

Airport Owner/Operator Responsibilities

To ensure that the ALUC is able to fulfill its statutory responsibilities, San Jose International Airport management should:

- Notify the ALUC of operational or physical changes at any of the airports they manage, such as aircraft flight tracks, airfield configuration, structural development, relocation of facilities, and proposed new and/or updates to planning documents.
- Notify the ALUC of any changes that may affect Federal Aviation Regulations (FAR) Part 77 height restriction surfaces or CNEL aircraft noise contours.
- Provide CNEL noise contour data including the most recent actual data as well as forecasts covering at least twenty years into the future.

COMPATIBILITY POLICIES

The compatibility of land uses in the vicinity of the Airport will be evaluated for each of the potential land use impact categories in terms of the compatibility policies established for each category of concern. The graphic illustrations of each area of concern presented in this ALUCP are to be included in the evaluation. The following compatibility policies will be used for ALUC consistency review.

General Compatibility

Policies

G-1 In the case of conflicting policies, the most restrictive policy shall be applied.

G-2 If a project falls into an area within two or more Airport Influence Areas (AIA), the most restrictive conditions from each separate airport ALUCP shall apply to the project.

G-3 The Airport is exempt from the policies of this ALUCP for the development of projects on airport property that are directly related to airport operations (examples: terminals, FBOs, fuel storage, passenger and employee parking). This policy does not relieve the Airport of its other obligations to the ALUC, such as providing Airport Master Plan Updates for ALUC review.

G-4 Local jurisdictions should encourage the conversion of land uses that are currently incompatible with this ALUCP to uses that are compatible, where feasible.

G-5 Where legally allowed, dedication of an avigation easement to the City of San Jose shall be required to be offered as a condition of approval on all projects located within an Airport Influence Area, other than reconstruction projects as defined in paragraph 4.3.7. All such easements shall be similar to that shown as Exhibit 1 in Appendix A.

G-6 Any proposed uses that may cause a hazard to aircraft in flight are not permitted within the AIA. Such uses include electrical interference, high intensity lighting, attraction of birds (certain agricultural uses, sanitary landfills), and activities that may produce smoke, dust, or glare. This policy requires the height at maturity of newly planted trees to be considered to avoid future penetration of the FAA FAR Part 77 Surfaces.

G-7 All new exterior lighting or large video displays within the AIA shall be designed so as to create no interference with aircraft operations. Such lighting shall be constructed and located so that only the intended area is illuminated and off-site glare is fully controlled. The lighting shall be arrayed in such a manner that it cannot be mistaken for airport approach or runway lights by pilots.

G-8 These policies apply to short term (temporary) uses a well as long term uses.

Noise Compatibility

The objective of noise compatibility criteria is to minimize the number of people exposed to frequent and/or high levels of aircraft noise.

Policies

N-1 The Community Noise Equivalent Level (CNEL) method of representing noise levels shall be used to determine if a specific land use is consistent with the ALUCP.

N-2 In addition to the other policies herein, the Noise Compatibility Policies presented in Table 4-1 shall be used to determine if a specific land use is consistent with this ALUCP.

N-3 Noise impacts shall be evaluated according to the Aircraft Noise Contours presented on Figure 5.

N-4 No residential or transient lodging construction shall be permitted within the 65 dB CNEL contour boundary unless it can be demonstrated that the resulting interior sound levels will be less than 45 dB CNEL and there are no outdoor patios or outdoor activity areas associated with the residential portion of a mixed use residential project or a multi unit residential project. (Sound wall noise mitigation measures are not effective in reducing noise generated by aircraft flying overhead.)

N-5 All property owners within the Airport Influence Area who rent or lease their property for residential use shall include in their rental/lease agreement with the tenant, a statement advising that they (the tenants) may be subject to some of the annoyances or inconveniences associated with proximity to airport operations (for example: noise, vibration, or odors). See AB2776 (2002).

N-6 Noise level compatibility standards for other types of land uses shall be applied in the same manner as the above residential noise level criteria. Table 4-1 presents acceptable noise levels for other land uses in the vicinity of the Airport.

N-7 Single-event noise levels (SENL) from single aircraft overflights are also to be considered when evaluating the compatibility of highly noise-sensitive land uses such as schools, libraries, outdoor theaters, and mobile homes. Single-event noise levels are especially important in the areas regularly overflown by aircraft, but which may not produce significant CNEL contours, such as the down-wind segment of the traffic pattern, and airport entry and departure flight corridors.

Height Compatibility

The objective of height compatibility criteria is to avoid development of land uses, which, by posing hazards to flight, can increase the risk of an accident occurring.

Policies

H-1 Any structure or object that penetrates the Federal Aviation Regulations Part 77, *Objects Affecting Navigable Airspace*, (FAR Part 77) surfaces as illustrated in Figure 6, is presumed to be a hazard to air navigation and will be considered an incompatible land use, except in the following circumstance. If the structure or object is above the FAR Part 77 surface, the proponent may submit the project data to the FAA for evaluation and air navigation hazard determination, in which case the FAA's determination shall prevail.

Table 4 - 1

NOISE COMPATIBILITY POLICIES

LAND USE CATEGORY	CNEL					
	55-60	60-65	65-70	70-75	75-80	80-85
Residential – low density Single-family, duplex, mobile homes	*	**	***	****	****	****
Residential – multi-family, condominiums, townhouses	*	**	***	****	****	****
Transient lodging - motels, hotels	*	*	**	****	****	****
Schools, libraries, indoor religious assemblies, hospitals, nursing homes	*	***	****	****	****	****
Auditoriums, concert halls, amphitheaters	*	***	***	****	****	****
Sports arena, outdoor spectator sports, parking	*	*	*	**	***	****
Playgrounds, neighborhood parks	*	*	***	****	****	****
Golf courses, riding stables, water recreation, cemeteries	*	*	*	**	***	****
Office buildings, business commercial and professional, retail	*	*	**	***	****	****
Industrial, manufacturing, utilities, agriculture	*	*	*	***	***	****
** Conditionally Acceptable	insulation acceptable adversely New cons only after requirement included in affected. <u>Residentia</u>	n requirem e in these a <u>affected.</u> truction or a detailed nts is mad n the desig <u>al:</u> Conven and fresh a	developm analysis o e and need gn. Outdo tional con	bile homes ne outdoor nent should f the noise led noise i or activitie struction,	ny specia may not l activities d be under reduction nsulation f s may be a but with cl	taken features adversely
*** Generally Unacceptable	New construction or development should be discouraged. If new construction or development does proceed, a detailed analysis of the noise reduction requirements must be made and needed noise insulation features included in the design. Outdoor activities are likely to be adversely affected.					
**** Unacceptable	New cons	truction or	· developm	ient shall r	not be und	ertaken.

Source: Based on General Plan Guidelines, Appendix C (2003), Figure 2 and Santa Clara County ALUC 1992 Land Use Plan, Table 1

H-2 Any project that may exceed a FAR Part 77 surface must notify the Federal Aviation Administration (FAA) as required by FAR Part 77, Subpart B on FAA Form 7460-1, *Notice of Proposed Construction or Alteration*. (Notification to the FAA under FAR Part 77, Subpart B, is required even for certain proposed construction that does not exceed the height limits allowed by Subpart C of the FARs).

Tall Structure Compatibility

Structures of a height greater than 200 feet above ground level can be a special hazard to aircraft in flight.

Policies

T-1 The applicant for any proposed project anywhere in the County for construction or alteration of a structure (including antennas) higher than 200 feet above ground level shall submit to the FAA a completed copy of FAA Form 7460-1, *Notice of Proposed Construction or Alteration*. A copy of the submitted form shall be submitted to the Santa Clara County ALUC as well as a copy of the FAA's response to this form.

T-2 Any proposed project anywhere in the County for construction or alteration of a structure (including antennas) higher than 200 feet above ground level shall comply with FAR 77.13(a)(1) and shall be determined inconsistent if deemed to be a hazard by the FAA or if the ALUC determines that the project has any impact on normal aircraft operations or would increase the risk to aircraft operations.

Safety Compatibility

The objective of safety compatibility criteria is to minimize the risks associated with potential aircraft accidents. These include the safety of people on the ground and the safety of aircraft occupants. Land uses of particular concern are those in which the occupants have reduced effective mobility or are unable to respond to emergency situations.

Policies

S-1 These policies and the Safety Zone Compatibility Policies presented in Table 4-2 shall be used to determine if a specific land use is consistent with the ALUCP. Safety impacts shall be evaluated according to the Airport Safety Zones presented on Figure 7.

S-2 Schools, hospitals, nursing homes, and other uses in which the majority of occupants are children, elderly, and/or disabled shall be prohibited within the Runway Protection Zones (RPZs), Inner Safety Zones (ISZs), Turning Safety Zones (TSZs), Sideline Safety Zones (SSZs), and Outer Safety Zones (OSZs) presented in Table 3-2.

S-3 Amphitheaters, sports stadiums and other very high concentrations of people shall be prohibited within the Runway Protection Zones (RPZs), Inner Safety Zones (ISZs), Turning Safety Zones (TSZs), Sideline Safety Zones (SSZs) and Outer Safety Zones (OSZs) presented in Figure 7.

S-4 Storage of fuel or other hazardous materials shall be prohibited in the Runway Protection Zone. Above ground storage of fuel or other hazardous materials shall be prohibited in the Inner Safety Zone and Turning Safety Zone. In the Sideline Safety Zones and Outer Safety Zones, above ground storage of fuel or other hazardous materials not associated with aircraft use should be discouraged.

S-5 In addition to the requirements of Table 4-2, open space requirements, for sites which can accommodate an open space component, shall be established at the general plan level for each safety zone where feasible as determined by the local jurisdiction, as individual parcels may be too small to accommodate the minimum-size open space requirement. To qualify as open space, an area must be free of buildings and have minimum dimensions of at least 75 feet wide by 300 feet long along the

normal direction of flight. Streets and parks may function as such open spaces without limitations on vegetation or right of way improvements. The alignment of streets to runways, clustering of development and provision of contiguous landscaping and parking areas will be encouraged to increase the size of open space areas.

Table 4 - 2

SAFETY ZONE COMPATIBILITY POLICIES

Turning Safety Zone – TSZ	maximum 120 people per acre (includes open area and parking area required for the building's occupants and one-half of the adjacent street area) Nonresidential, maximum 200 people	Requirements100 percent(No structures allowed)30 percent of gross area open. No structures or concentrations of people between or within 100 feet of the extended runway centerlines.20 percent of gross area	Agricultural activities, roads, open low- landscaped areas. No trees, telephone poles or similar obstacles. Occasional short-term transient vehicle parking is permitted. No residential. Nonresidential uses should be activities that attract relatively few people. No shopping centers, restaurants, theaters, meeting halls, stadiums, multi-story office buildings, labor-intensive manufacturing plants, educational facilities, day care facilities, hospitals, nursing homes or similar activities. No hazardous material facilities (gasoline stations, etc.). Residential - if non-residential uses are not
Zone – RPZ Inner Safety Zone – ISZ I Turning Safety Zone – I TSZ	(No people allowed) Nonresidential, maximum 120 people per acre (includes open area and parking area required for the building's occupants and one-half of the adjacent street area) Nonresidential, maximum 200 people	(No structures allowed) 30 percent of gross area open. No structures or concentrations of people between or within 100 feet of the extended runway centerlines.	landscaped areas. No trees, telephone poles or similar obstacles. Occasional short-term transient vehicle parking is permitted. No residential. Nonresidential uses should be activities that attract relatively few people. No shopping centers, restaurants, theaters, meeting halls, stadiums, multi-story office buildings, labor-intensive manufacturing plants, educational facilities, day care facilities, hospitals, nursing homes or similar activities. No hazardous material facilities (gasoline stations, etc.).
Turning Safety Zone – ISZ	maximum 120 people per acre (includes open area and parking area required for the building's occupants and one-half of the adjacent street area) Nonresidential, maximum 200 people	area open. No structures or concentrations of people between or within 100 feet of the extended runway centerlines.	activities that attract relatively few people. No shopping centers, restaurants, theaters, meeting halls, stadiums, multi-story office buildings, labor-intensive manufacturing plants, educational facilities, day care facilities, hospitals, nursing homes or similar activities. No hazardous material facilities (gasoline stations, etc.).
rsz i	maximum 200 people	20 percent of gross area	Residential - if non-residential uses are not
ł	area and parking area	Minimum dimensions: 300 ft by 75 ft parallel to the runway(s).	feasible, allow residential infill to existing density. No regional shopping centers, theaters, meeting halls, stadiums, schools, day care centers, hospitals, nursing homes or similar activities. No hazardous material facilities (gasoline stations, etc.).
OSZ I	Nonresidential, maximum 300 people per acre (includes open area and parking area required for the building's occupants and one-half of the adjacent street area)	20 percent of gross area	Residential - if non-residential uses are not feasible, allow residential infill to existing density. No regional shopping centers, theaters, meeting halls, stadiums, schools, large day care centers, hospitals, nursing homes or similar activities. No above ground bulk fuel storage.
SSZ I	Nonresidential, maximum 300 people per acre (includes open area and parking area required for the building's occupants and one-half of the adjacent street area)	30 percent of gross area	Residential - if non-residential uses are not feasible, allow residential infill to existing density. No regional shopping centers, theaters, meeting halls, stadiums, schools, large day care centers, hospitals, nursing homes or similar activities. No above ground bulk fuel storage.
Fraffic Pattern Zone – 1 FPZ	No Limit	10 percent of gross area located within one-half mile of the project	Residential – No Limit. No sports stadiums (greater than 20,000 person capacity) or similar uses with very high concentration of people. Note that this applies only to those areas inside the Airport Influence Area. (See Paragraph 3.5.7, Pg 3-16) artment of Transportation, Division of Aeronautics

S-6 The principal means of reducing risks to people on the ground is to restrict land uses so as to limit the number of people who might gather in areas most susceptible to aircraft accidents. A method for determining the concentration of people for various land uses is presented in Section 5.0, Implementation.

S-7 The following uses shall be prohibited in all Airport Safety Zones:

- Any use which would direct a steady light or flashing light of red, white, green, or amber colors associated with airport operations toward an aircraft engaged in an initial straight climb following takeoff or toward an aircraft engaged in a straight final approach toward a landing at an airport, other than an FAA-approved navigational signal light or visual approach slope indicator.
- Any use that would cause sunlight to be reflected towards an aircraft engaged in an initial straight climb following takeoff or towards an aircraft engaged in a straight final approach towards a landing at an airport.
- Any use which would generate smoke or water vapor, or which would attract large concentrations of birds, or which may otherwise negatively affect safe air navigation within the area.
- Any use which would generate electrical interference that may be detrimental to the operation of aircraft and/or aircraft instrumentation, communication or navigation equipment.

S-8 In unique cases an exception can be granted, at the discretion of the ALUC, on the basis of mitigation measures proposed by the applicant which would result in the final project improving the overall safety in the safety zones in comparison to the situation existing prior to the project. An example of such a possible mitigation is the removal of existing incompatible structures in exchange for constructing less incompatible structures. The following conditions must be met for this variance to be granted:

- a. There must be a clear, demonstrable net improvement in safety.
- b. The mitigation must provide a permanent improvement in safety. For instance, in the example above, the removed structures could not be replaced by other structures at a later date.

Overflight

The objective of the overflight compatibility criteria is to assist those persons who are highly annoyed by overflights or have an above-average sensitivity to aircraft overflights to avoid living in locations where these impacts may occur.

Policies

O-1 All new projects within the AIA that are subject to discretionary review and approval shall be required to dedicate in compliance with state law, an avigation easement to the City of San Jose. The avigation easement shall be similar to that shown as Exhibit 1 in Appendix A.

(In September of 2002 Assembly Bill AB2776 was signed into law and became effective on January 1, 2004. This statute requires that as part of the real estate transfer process, the residential property purchaser be informed if the property is in an Airport Influence Area and be informed of the potential impacts resulting from the associated airport.)

Reconstruction

Reconstruction as used in this ALUCP is the rebuilding of a legally established structure located in any of the safety zones, to its original conditions (typically due to a fire, or earthquake damage or destruction). "Original conditions" means the same or lesser footprint, height and intensity of use. Reconstruction projects may be approved under the following policies:

Policies

R-1 Reconstruction projects that are not subject to a previous avigation easement shall not be required to provide an avigation easement as a condition for approval, unless required by R-3.

R-2 Residential reconstruction projects must include noise insulation to assure interior noise levels of less than 45 dB CNEL.

R-3 An application for reconstruction increasing the structure's internal square footage, footprint square footage, height, and/or intensity of use may be approved if the local agency determines that such increase will have no adverse impact beyond that which existed with the original structure. However, a project approved under this policy shall require the property owner to offer and the local agency shall accept an avigation easement to the jurisdiction operating the airport, similar to Exhibit 1 in the Appendix.

Modification

Modification as used in this ALUCP is defined as the modification of approvals and unbuilt development that does not change the intensity of development. Examples are rezoning to change the setbacks, permit amendments or revised architecture, etc.

Policies

M-1 Modifications shall be transmitted to the ALUC staff for review and comment.

Infill

The term "infill" as used in this ALUCP is defined as the development of vacant or underutilized residential properties located in a safety zone, of less than 0.25 acres in size, in areas that are already substantially developed with uses not ordinarily permitted by the ALUCP compatibility criteria. In some circumstances, infill projects may be acceptable if the following criteria are met.

Redevelopment is not considered infill. The term "redevelopment" as used in this ALUCP is defined as land that previously contained a building that was removed or demolished with the intent of replacing the building with a new building.

Policies

I-1 Infill projects must comply with paragraph 4.3.5 and table 4-2 of this ALUCP with the exception of the land use density requirements.

I-2 Infill projects may be approved if all of the following conditions are met:

- a) The total contiguous undeveloped land area at this location is less than 0.25 acres in size. Note that this means the total contiguous undeveloped land area, not just the land area being proposed for development. Lots larger than 0.25 acres shall not be considered for infill.
- b) The site is already surrounded on three sides and a street, or two sides and two streets, by the same land use as that being proposed.
- c) The local agency determines that the project will create no adverse safety impacts beyond those that already exist due to the existing incompatible land uses.
- d) Where legally feasible the property owner shall offer and the local agency shall accept an avigation easement to the jurisdiction operating the airport, similar to Exhibit 1 in the Appendix.

Section 5

IMPLEMENTATION

CONSISTENCY WITH LOCAL PLANS AND ZONING

The California State Aeronautics Act {Public Utilities Code: Division 9, Part 1, Chapter 4, Article 3.5, Section 21670 et seq} places the responsibility for implementing and enforcing this Airport Land Use Compatibility Plan (ALUCP) on the local governmental agencies responsible for land use planning within each airport's Airport Influence Area (AIA).

Once the ALUC has adopted a revised (or new) ALUCP, and transmitted that ALUCP to an affected local agency that local agency is mandated to incorporate the ALUCP's provisions into its General and/or Specific Plan(s) within 180 days {Government Code 65302.3(b)}, unless all or portions of the ALUCP are overruled, in which case the 180 day requirement is reset to the overrule date. The local agency is encouraged to adopt zoning ordinance(s) that implement the policies of their General/Specific Plan(s).

If a local agency decides not to incorporate the ALUCP policies verbatim in its General and/or Specific plans, it may overrule portions (or all of) the ALUCP if it finds that its General and/or Specific Plans are consistent with the State Aeronautics Act, PUC 21670 et seq. The overrule process requires a two-thirds vote of the local agency's governing body, supported by specific findings which demonstrate that the plan(s) satisfy the purposes of the State Aeronautics Act {PUC 21670 et seq} and guidance of the state's Airport Land Use Planning Handbook.

During the amendment process and subsequent to adoption of revised General and/or Specific Plan(s) by a local agency, the ALUC is required to promptly review both the draft and final Plan(s) for and ALUCP consistency determination {PUC 21676}.

LAND USE DESIGNATIONS

The most fundamental means of assuring compatibility between an airport and surrounding land uses is by the designation of appropriate land uses in local general plans, specific plans, and zoning ordinances. Even with the designation of appropriate land uses, the long-term maintenance of airports and land use compatibility is often difficult to achieve.

Land use designations can be limited in the degree of restrictiveness that can be applied. Overly restrictive land use regulations may raise constitutional questions to the taking of private property without just compensation. This is particularly applicable in areas near the ends of the runways where such extreme restrictions may be appropriate. For this reason airport owners/operators are encouraged to purchase an interest in the land containing the Runway Protection Zones in order to effect the purposes of this Plan.

Land use designations for an area for different uses than already exist may encourage change in the long term, but it may not eliminate existing incompatible uses. Other actions such as fee simple acquisition may be necessary to bring about the changes.

Airport Overlay Zones

One way of achieving aviation-oriented land use designations is adoption of an overlay or combining zone. An overlay zone supplements local land use designations by adding specific noise and, often more importantly, safety criteria (e.g., maximum number of people on the site, site design, and open space criteria, height restrictions, etc.) applicable to future development in the AIA.

An airport overlay zone has several important benefits. Most importantly, it permits the continued utilization of the majority of the design and use policies contained in the existing zones. At the same time, it provides a mechanism for implementation of restrictions and conditions that may apply to only a few types of land uses within a given land use category or zoning district. This avoids the need for a large number of discrete zoning districts. It also enables local jurisdictions to use the policies provided in the ALUCP, rather than through redefinition of existing zoning district descriptions.

The County and cities should consider adopting in their zoning codes an Airport Overlay District Zone (Airport Safety Overlay Zone), which should include the following:

- Noise Insulation Standards In areas that will potentially be impacted by noise, the Airport Overlay District Zone could be used to assure compliance with the State statutes regarding interior noise levels. The Overlay District Zone could specify the construction techniques necessary to meet the requirements.
- Height Limitations Restrictions on the height of buildings, antennas, trees, and other objects near the Airport, as defined by Federal Aviation Regulations (FAR) Part 77, Subpart C, and regulated by the California Aeronautics Law, can be implemented as part of the Airport Overlay District Zone.
- FAA Notification Requirements The Airport Overlay District Zone also can be used to assure that project developers are informed about the need for compliance with the notification requirements of FAR Part 77. Subpart B of the regulations requires that the proponent of any project that exceeds a specified set of height criteria submit a FAA Form 7460-1 *Notice of Proposed Construction or Alteration* to the FAA prior to commencement of construction. The height criteria associated with this notification requirement are lower than those in FAR Part 77, Subpart C, which define airspace obstructions. The purpose of the notification is to determine if the proposed construction would constitute a potential hazard or obstruction to flight. Notification is not required for proposed structures that would be shielded by existing structures or by natural terrain of equal or greater height, where it is obvious that the proposal would not adversely affect air safety. Whenever possible, the FAA No Hazard Determination shall be obtained by the project proponent prior to submitting a referral for a consistency determination.
- Maximum Densities The principal noise and safety compatibility standards in the ALUCP are expressed in terms of dwelling units per acre for residential uses and people per acre for other land uses. These standards can either be included as is in the Airport Overlay District Zone or used to modify the underlying land use designations. For residential land uses, the correlation between the compatibility criteria and land use designations is direct. For other land uses, the implications of the density limitations are not as clear. One step that can be taken by local governments is to establish a matrix indicating whether specific types of land uses are or are not compatible with each of the four compatibility zones. To be useful, the land use categories will need to be more detailed than typically provided by general plan or zoning ordinance land use designations. When calculating density, the project site shall be the area used in the calculation.
- **Open Space Requirements** ALUCP criteria regarding AIA open space suitable for emergency aircraft landings can be implemented by the Airport Overlay District Zone. These criteria are most effectively carried out by planning at the general or specific plan level, but may also need to be addressed in terms of development restrictions on large parcels.

Avigation Easements

Avigation easements are another type of land use control measure available to local jurisdictions. Historically, avigation easements have been used to establish height limitations, prevent other flight hazards, and prevent noise impacts. More recently, they have been used as a form of buyer awareness - the recording of an easement against a property ensures that prospective buyers of the property are informed about the Airport impacts. (See the Appendix for a typical Avigation Easement).

An avigation easement applies only to the specific property to which it is attached and it is binding on all subsequent owners of the property. Avigation easements can be obtained either by purchase or by required dedication.

• **Purchase** - Acquisition of avigation easements for a monetary amount is usually done by the Airport owner, which may or may not be the same as the local land use jurisdiction. In most instances, the purchase of avigation easements is limited to property within Runway Protection Zones or elsewhere very close to the Airport's boundaries where some significant degree of restriction or impact is involved.

• **Dedication** - Required dedication of avigation easements is sometimes set as a condition for local jurisdiction approval of a proposed land use development, especially a residential development, in the vicinity of an Airport. Generally, when avigation easements are obtained in this manner, they are primarily intended to serve as a comprehensive and stringent form of a buyer awareness measure.

A standard avigation easement conveys the following property rights from the owner of the property to the holder of the easement:

- **Overflight** A right-of-way for free and unobstructed passage of aircraft through the airspace over the property at any altitude above a surface specified in the easement (in accordance with Federal Aviation Regulations Part 77 and/or criteria for terminal instrument procedures).
- **Impacts** A right to subject the property to noise, vibration, fumes, dust, and fuel particle emissions associated with airport and aircraft activity.
- **Height Limits** A right to prohibit the construction or growth of any structure, tree, or other object that would penetrate the acquired airspace.
- Access and Abatement A right-of-entry onto the property, with appropriate advance notice, for the purpose of removing, marking, or lighting any structure or other object that enters the acquired airspace.
- Other Restrictions A right to prohibit electrical interference, glare, misleading light sources, visual impairments, and other hazards to aircraft from being created on the property.

Easements that convey only one or more of these rights are common. An easement containing only the first two rights is usually referred to as an overflight or noise easement. The latter three rights are often collectively called a height-limit or airspace easement. Overflight easements are useful in locations sufficiently distant from an airport where height limits and other restrictions are not a concern. Heightlimit easements have most frequently been obtained by purchase of properties close to an airport where restrictions on the height of objects are necessary. Because height-limit easements do not include the overflight easement rights, there is little apparent advantage to obtaining them rather than a complete avigation easement.

Buyer Awareness Measures

Buyer awareness is an umbrella category for types of airport/land use compatibility measures whose objective is to ensure that prospective buyers of property in the vicinity of an airport are made aware of the airport's existence and the impacts that the airport activity has on surrounding land uses. Avigation easements are the most definitive form of a buyer awareness measure. Buyer awareness can also be successfully implemented through other types of programs. Two primary methods are deed notices and real-estate disclosure statements.

• **Deed Notices.** Deed notices are statements recorded with the County Clerk-Recorder disclosing that the property is subject to routine overflights and associated noise and other impacts by aircraft operating at a nearby airport. An ideal application of deed notices is as a condition of approval for development of residential land use in airport-vicinity locations where neither noise nor safety are significant factors, but frequent aircraft overflights may be annoying to some people. In addition to being recorded with the deed to a property, the notices should be recorded with parcel maps and any tentative or final subdivision maps. (See the Appendix for a typical Deed Notice).

Deed notices are similar to avigation or other aviation-related easements in that they become part of the title to a property and thus are a permanent form of buyer awareness. The distinguishing difference between deed notices and avigation easements is that deed notices only serve as a disclosure of potential overflights, whereas avigation easements convey an identified set of property rights. In locations where height limitations or other land use restrictions are unnecessary, deed notices have the advantage of being

less cumbersome to define. Also, they have less appearance of having a negative effect on the value of the property.

• **Real Estate Disclosure Statements.** A more comprehensive form of buyer awareness program is to require that information about an Airport Influence Area be disclosed to prospective buyers of all airport-vicinity properties prior to the transfer of title. The advantage of this type of program is that it applies to previously existing land uses as well as to new development.

This type of program can be implemented through adoption of a local ordinance requiring real estate disclosure upon the transfer of title or it can be established in conjunction with the adoption of an airport overlay zone. Notification describing the zone and discussing its significance could be formally sent to all local real-estate brokers and title companies. The brokers would be obligated by State law to pass it along to prospective buyers after receiving this information.

At a minimum, the area covered by a real estate disclosure program should include the Airport Influence Area as established in the ALUCP. The boundary also could be defined to coincide with the boundaries of an airport overlay zone.

Methods of Calculating Density and Building Occupancy

The Safety Compatibility Policies for non-residential uses limit the persons per acre in certain safety zones. Determining the maximum number of persons likely to occupy a structure is not an exact science, however, the following methods are available to provide a reasonable estimate of how many persons will use a proposed facility.

- **Parking Ordinance.** Most jurisdictions have parking regulations, which specify how many parking spaces are required for particular types of uses. Once an assumption is made regarding the number of persons per vehicle, an estimate can be made of the maximum number of persons that could occupy the structure. The assumption of persons per vehicle must be based on the type of use.
- Number of Seats. If the proposed use provides seating for its patrons, such as a restaurant, it is relatively easy to determine the maximum number of people that could occupy the structure.
- Uniform Building Code. The Uniform Building Code (UBC) specifies a certain number of square feet per occupant that are required for certain uses. This number can be determined through contact with the city or County Building Department.
- **LEED Green Building Council.** The U.S. Green Building Council's Leadership in Energy and Environmental Design (LEED), Building Design and Construction, Core and Shell Appendix presents a method for calculating approximate building Default Occupancy Count. Use the LEED default occupancy index gross square feet per occupant for General Office. The People per Acre allowance for the site is obtained by using the Building Gross Square Feet divided by Site Area in Gross Acres and the result divided by 250.
- Similar Uses. Certain uses may require an estimate based on a survey of similar uses. This method is more difficult but is appropriate for uses, which because of the nature of the use, cannot be reasonably estimated based on parking or square footage.

Section 6

BIBLIOGRAPHY

BridgeNet International, Inc., <u>Mineta San Jose International Airport Noise Assessment for the Master Plan</u> <u>Environmental Impact Report</u>, October 2019

BridgeNet International, Inc., Mineta San Jose International Airport Noise Contours – EIR Impact Scenario 2 Increase, September 27, 2021.

California Building Standards Commission, Title 24, *California Building Standards Code, 1998*, California Building Code, Volume 1, Appendix Chapter 12, Division IIA, Section 1208A.8, pg. 1-332

California Code of Regulations, Title 21, <u>Public Works, 1998, Division 2.5, Division of Aeronautics,</u> <u>Chapter 6, Noise Standards</u>, December 2022

California Department of Transportation, Division of Aeronautics, <u>California Airport Land Use Planning</u> <u>Handbook</u>, October 2011.

California Department of Transportation, Division of Aeronautics, <u>California Aviation System Plan</u>2020, August 18, 2021

City of San Jose Airport Department, <u>Norman Y. Mineta San Jose International Airport, Amendment to</u> <u>Airport Master Plan, Integrated Final EIR</u>, April 2020

City of San Jose, Envision San Jose 2040 General Plan, November 3, 2022

City of San Jose, Updated Airport Facility and Facility Requirements Analysis, September 13, 2017

City of Santa Clara, <u>City of Santa Clara 2010-2035 General Plan</u>, Appendix 8.14, Noise, November 16, 2010

County of Santa Clara, <u>Santa Clara County General Plan, 1995-2010</u>, adopted by the County Board of Supervisors on December 20, 1994

Federal Interagency on Noise (FICON), Federal Agency Review of Selected Airport Noise Analysis Issues, 1992

Federal Interagency on Aviation Noise (FICAN), Effects of Aviation Noise on Awakenings from Sleep, 1997

Kimley Horn Associates, RIM Study Technical Memorandum: <u>Updated Airport Capacity and Facility</u> <u>Requirements Analysis</u>, September 2017

Santa Clara County Airport Land Use Commission, Land Use Plan for Areas Surrounding Santa Clara County Airports, Adopted September, 1992

State of California, Governor's Office of Planning and Research, *General Plan Guidelines, Appendix D*, July 31, 2017 (formerly Office of Noise Control Guidelines)

U.S. Department of Transportation, Federal Aviation Administration, <u>5010 report, Norman Y Mineta San</u> Jose Intl Airport, February 23, 2023

U.S. Department of Transportation, Federal Aviation Administration, <u>AC 150/5300-13, Airport Design</u>, March 31, 2022

U.S. Department of Transportation, Federal Aviation Administration, <u>National Plan of Integrated Airport</u> <u>Systems (NPIAS)</u> 2023-2027, September 30, 2022 U.S. Department of Transportation, Federal Aviation Administration, <u>Neighborhood Environmental</u> <u>Survey</u>, March 29, 2022

U.S. Department of Transportation, Federal Aviation Administration, <u>Terminal Area Forecasts</u>, FY 2022 March 16, 2023

U.S. Department of Transportation, Federal Aviation Regulations Part 25, <u>Airworthiness Standards:</u> <u>Transport Category Airplanes</u>, 2023

U.S. Department of Transportation, Federal Aviation Regulations Part 36, <u>Aircraft Type and Airworthiness</u> <u>Certification</u>, 2023

U.S. Department of Transportation, Federal Aviation Regulations Part 77, <u>Objects Affecting Navigable</u> <u>Airspace</u>, 2023

U.S. Department of Transportation, Federal Aviation Regulations Part 150, <u>Airport Noise Compatibility</u> <u>Planning</u>, 2023

U.S. Green Building Council, *Leadership in Energy and Environmental Design (LEED), Building Design and Construction, Core and Shell, Appendix 1*, 2009

APPENDIX A

Sample Implementation Documents

Some ALUC approvals may require the dedication of Avigation Easements or use of Deed Notices in selected areas around the Airport. Examples might be the dedication of Avigation Easements for any development within the Traffic Pattern Zone, especially within the Safety Zones and Runway Protection Zones. Deed Notices might be more appropriate for development outside the Traffic Pattern Zone but within the Airport Influence Area.

Examples of these documents are presented on the following pages.

Exhibit 1 – Avigation EasementExhibit 2 – Deed Notice

Exhibit 2 – Deed Notice

Exhibit 1 Sample Avigation Easement

AVIGATION EASEMENT DEED

[list owners of property in exact form as on deed for property] (hereinafter "Grantor") hereby grant an avigation easement to the City of San Jose, a political subdivision in the State of California (hereinafter "Grantee").

The Grantor, for good and valuable consideration, the receipt and sufficiency of which are hereby acknowledged, does hereby grant to the Grantee, its successors and assigns, a perpetual and assignable easement over the following described parcel of land in which the Grantor holds fee title. The property which is subject to this Avigation Easement is located at [insert address and assessor's parcel number] and is more particularly described on Exhibit A attached hereto and incorporated herein (hereinafter "Property").

The easement conveyed herein ("Avigation Easement") applies to both the Property and the airspace above an imaginary plane over the Property (hereinafter "Airspace"), which is described as follows:

The imaginary plane above the hereinbefore described real property, as such plane is defined by Part 77 of the Federal Aviation Regulations and consists of a plane [describe approach, transition, or horizontal surface]: the elevation of said plane being based upon the official FAA San Jose International Airport elevation of ______ feet Above Mean Sea Level (AMSL), the approximate dimensions of which said plane are described and shown on Exhibit B attached hereto and incorporated herein by reference.

The purposes of this Avigation Easement include, but are not limited to, the following:

- (1) The use and benefit of the public for the continuing right to fly, or cause or permit the flight by any and all persons, or any aircraft, of any and all kinds now or hereafter known, in, through, across, or about any portion of the Property and Airspace; and
- (2) The right to cause or create, or permit or allow to be caused or created within all space above the existing surface of the Property and any and all Airspace above the Property, such noise, vibration, currents and other effects of air, illumination and fuel consumption as may be inherent in, or may arise or occur from or during the operation of aircraft of any and all kinds, now or hereafter known or used, for navigation of or flight in air; and
- (3) A continuing right to clear and keep clear from the Property and Airspace any portions of buildings, structures, or improvements of any kinds, and of trees or other objects, including the right to remove or demolish those portions of such buildings, structures, improvements, trees, or other things which extend into or above the Airspace, and the right to cut to the ground level and remove any trees which extend into or above the Airspace; and
- (4) The right to mark and light, or cause or require to be marked or lighted, as obstructions to air navigation, any and all buildings, structures, or other improvements, and trees or other objects which extend into or above the Airspace; and
- (5) The right of ingress to, passage within, and egress from the Property for the purposes described in subparagraphs (3) and (4) above at reasonable times and after reasonable notice.

For and behalf of itself, its successors and assigns, the Grantor hereby covenants with the Grantee, for the direct benefit of the real property constituting the San Jose International Airport (hereinafter

"Airport"), that neither the Grantor, nor its successors in interest or assigns will construct, install, erect, place or grow in or upon the Property, nor will they allow, any building structure, improvement, tree or other object to extend into or above the Airspace or constitute an obstruction to air navigation, or to obstruct or interfere with the use of this Avigation Easement.

This Avigation Easement shall be deemed both appurtenant to and for the direct benefit of that real property which constitutes the Airport in the County of Santa Clara, State of California; and shall further be deemed in gross, being conveyed to the Grantee for the benefit of the Grantee and to any and all members of the general public who may use Airspace for landing at, taking off from or operating such aircraft in or about the Airport, or in otherwise flying above the Property or through said Airspace.

Grantor, together with its successors in interest and assigns, hereby waives its right to legal action against Grantee, its officers, employees, successors, and assigns for monetary damages or other redress due to impacts associated with aircraft operations in the air or on the ground at the Airport, including future increases in the volume or changes in location of said operations. Furthermore, Grantee, its officers, employees, successors, and assigns shall have no duty to avoid or mitigate such damages through physical modifications of airport facilities or establishment or modification of aircraft operational procedures or restrictions. This grant of Avigation Easement shall not operate to deprive the Grantor, its successors or assigns, of any rights which it may have against any air carrier or private operator for negligent or unlawful operation of aircraft.

These covenants and agreements run with the land and are binding upon the heirs, administrators, executors, successors and assigns of the Grantor, and, for the purpose of this Avigation Easement, the Property and Airspace hereinabove described constitute the servient tenement and property comprising the Airport is the dominant tenement.

DATED: _____

Name: _____

Name: _____

[Note: Signatures of grantors must be notarized.]

Exhibit 2

Sample Deed Notice

The following statement should be included on the deed and recorded by the transferor with the County Clerk-Recorder for any property located within the Airport Influence Area. This statement should also be included on any parcel map, tentative map or final map for subdivision approval for any property within the Airport Influence Area.

The Santa Clara County Airport Land Use Compatibility Plan identifies Airport Influence Areas. Properties within these areas are routinely subject to overflights by aircraft using the associated airport and, as a result residents may experience inconvenience, annoyance or discomfort arising from the noise or sight of such operations. State law (Public Utilities code sections 21670 et. Seq.) establishes the importance of public use airports to protection of the public interest of the people of the State of California. Residents of property near such airports should therefore be prepared to accept the inconvenience, annoyance or discomfort from normal aircraft operations. Residents also should be aware that the current volume of aircraft activity may increase in the future in response to government needs, Santa Clara County population and/or economic growth. Any subsequent deed conveying this parcel or subdivisions there of shall contain a statement in substantially this form.

APPENDIX B

Selected Excerpts California Airport Land Use Planning Handbook (January 2002)

Establishing Noise Compatibility Policies

[Page Summary-8]

"Compatibility plans should be based upon the noise contours for the time frame that results in the greatest noise impacts. Usually, this time frame is the long-range future (at least 20 years), but sometimes can be the present or a combination of the two. Also, for busy airports, the capacity of the runway system may be the best representation of potential long-range future activity levels."

[Pages 7-18,19]

"State statutes specify that airport land use compatibility plans must be based upon an airport development plan "that reflects the anticipated growth of the airport during at least the next 20 years." Forecasts having the required 20-year time horizon are normally included in airport master plans. The FAA, the Division of Aeronautics, and some regional planning agencies also prepare individual airport forecasts, some extending to 20 years.

For the purposes of compatibility planning, however, 20 years may be shortsighted. For most airports, a lifespan of more than 20 years can reasonably be presumed. Moreover, the need to avoid incompatible land use development will exist for as long as an airport exists. Once development occurs near an airport, it is virtually impossible or at least very costly and time consuming to change the land uses to ones which would be more compatible with airport activities

In conducting noise analyses for compatibility plans, the long-range time frame is almost always of greatest significance. Barring vast improvements in aircraft noise reduction technology, the growth in aircraft operations expected at most airports will result in larger noise contours. A possible exception to this trend is that, at some airports, planned changes in runway configuration or approach procedures could result in reduction of noise impacts in some portions of the airport environs. In these instances, a combination of current and future noise contours may be the appropriate basis for compatibility planning.

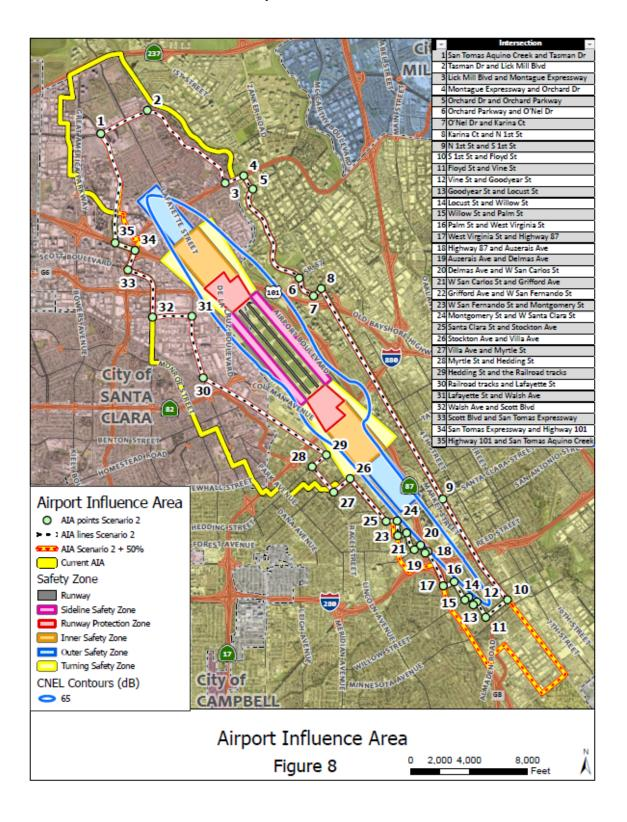
Past improvements in aircraft noise reduction technology or, more to the point, the elimination of older, noisier aircraft from the fleet have caused noise contours at some airports to shrink. One result of shrinking contour sizes during the late 1990s was pressure to allow residential and other noise-sensitive development closer to airports. Allowing such development might be reasonable in situations where no potential exists for the contours to expand back to their former size (for example, where policies to limit contour sizes have been adopted). However, whether future technology will again enable significant reduction in noise impacts is uncertain. Thus, looking to the long-range future, the scenario which has the greatest land use planning implications for most airports is that anticipated future growth in airport activity will result in expansion of noise contours.

GUIDANCE

The "at least" phrase in the statutory guidelines deserves emphasis. The 20-year time frame should be considered a minimum for compatibility plans. Noise impacts (as well as other compatibility concerns) should be viewed from the longest practical time perspective."

APPENDIX C

Bridgenet International, Inc SJC EIR Impact Senario 2 50% Increase



APPENDIX D

ANALYSIS OF MAXIMUN OPERATIONS AT SJC WBW

4/17/2023

References:

Amendment to Airport Master Plan, Integrated Final EIR, April 2020 (SJC 2020 EIR)
Kimley Horn Associates, RIM Study Technical Memorandum: <u>Updated Airport Capacity and Facility Requirements</u> <u>Analysis</u>, September 2017.
City of San Jose, <u>Updated Airport Facility and Facility Requirements Analysis</u> September 13, 2017
U.S. Department of Transportation, Federal Aviation Administration, <u>Airport Capacity Profiles</u>, August 2, 2022
Assumptions: Dual runway operation

Hours of operation: 6:30am to 11:30pm, (San Jose Code 25.03) & SJC 2020 EIR, Pg 256

Note that this policy does not apply to those General Aviation operations occurring during the curfew hours. Airfield operation capacity: <u>73 operations per hour</u>, Table 3.3-3 SJC 2020 EIR Pg 34

Average aircraft delay is projected to be 2.0 minutes, Table 3.3-5 SJC 2020 EIR, Pg 34. Note that other
airports (PHX and TPA) have 100 operations per hour per runway.similar
see
https://www.faa.gov/airports/planning capacity/profiles.

Calculations:

Total max annual airfield operations: 73/hr x 16 hours x 365 days per yr = $\frac{426,320 \text{ ops}}{426,320 \text{ ops}}$

SJC forecast of 237,710 ops (Table 3.3-1 SJC 2020 EIR). ALUC uses 356,565 ops or 84% of max over 16 hours. This is also known as Annual Service Volume (ASV).

Comments:

SJC 2020 EIR (above) on page 34, note 18 says: "Annual Service Volume (ASV) is the maximum number of aircraft operations an airfield can accommodate in a one-year period **without excessive delay** (emphasis added). ASV does not represent an absolute limit of operational capability of an airfield, but it is indicative of a level of service. Many airports operate above their calculated ASV."

RIM Study Pg 5, last sentence says: "Practical airfield capacity typically only becomes an issue of concern when average delay begins to exceed 4-6 minutes." Current projected average delay is 2.0 minutes (see above). Thus true airfield capacity is clearly above the 426,320 calculated above.

The ALUC believed that the SJC capacity study and the estimated number of annual operations is understating the potential number of annual operations. Neither the City of San Jose nor airport management have identified any constraint or stated policy on limiting the number of operations, beyond those stated in the curfew policy. Thus the ALUC agreed that 1.5 times the SJC estimated year 2037 number of operations was a reasonable alternative, equating to 356,565 operations per year.

APPENDIX B

INITIAL STUDY SOURCE LIST

- 1. Environmental Information Form https://www.sccgov.org/sites/dpd/DocsForms/Documents/EnvAss_Form.pdf
- 2. Field Inspection
- 3. Project Plans
- 4. Working knowledge of site and conditions
- 5. Experience with other Projects of This Size and Nature

6. County Expert Sources:

Geologist https://www.sccgov.org/sites/dpd/PlansOrdinances/GeoHazards/Pages/Geology.aspx Fire Marshal https://www.sccgov.org/sites/dpd/AboutUs/Fire/Pages/Fire.aspx Roads & Airports https://www.sccgov.org/sites/rda/Pages/rda.aspx Environmental Health https://www.sccgov.org/sites/deh/Pages/deh.aspx Land Development Engineering https://www.sccgov.org/sites/dpd/AboutUs/LDE/Pages/LDE.aspx Parks & Recreation https://www.sccgov.org/sites/parks/Pages/Welcome-to-Santa-Clara-County-Parks.aspx Zoning Administration, Comprehensive Planning, Architectural & Site Approval Committee Secretary

7. Agency Sources:

- a. Santa Clara Valley Water District
- b. https://www.valleywater.org/
- c. Santa Clara Valley Transportation Authority
- d. <u>http://www.vta.org/</u>
- e. Midpeninsula Regional Open Space District
- f. https://openspace.org/
- g. U.S. Fish & Wildlife Service
- h. https://www.fws.gov/
- i. CA Dept. of Fish & Game
- j. <u>https://www.wildlife.ca.gov/</u>
- k. Caltrans
- I. <u>https://dot.ca.gov/</u>
- m. U.S. Army Corps of Engineers
- n. <u>https://www.usace.army.mil/</u>
- o. Regional Water Quality Control Board
- p. <u>https://www.waterboards.ca.gov/</u>
- q. Public Works Depts. of individual cities

8. Planning Depts. of individual cities:

- a. Santa Clara County (SCC) General Plan https://www.sccgov.org/sites/dpd/PlansOrdinances/GP/Pages/GP.aspx
- b. The South County Joint Area Plan https://www.sccgov.org/sites/dpd/DocsForms/Documents/GP_Book_B.pdf
- 9. SCC Zoning Regulations (Ordinance) https://www.sccgov.org/sites/dpd/DocsForms/Documents/ZonOrd.pdf
- 10. County Grading Ordinance <u>https://library.municode.com/ca/santa_clara_county/codes/code_of_ordinances?nodeld=TITCCODELAUS_DIVC1</u> <u>2SULADE_CHIIIGRDR#TOPTITLE</u>
- 11. SCC Guidelines for Architecture and Site Approval https://www.sccgov.org/sites/dpd/DocsForms/Documents/ASA_Guidelines.pdf
- 12. SCC Development Guidelines for Design Review https://www.sccgov.org/sites/dpd/DocsForms/Documents/DR Guidelines.pdf
- 13. County Standards and Policies Manual (Vol. I Land Development)

https://www.sccgov.org/sites/dpd/DocsForms/Documents/StandardsPoliciesManual Vol1.pdf

- 14. Table 18-1-B of the Uniform Building Code (expansive soil regulations) [1994 version] http://digitalassets.lib.berkeley.edu/ubc/UBC 1994 v2.pdf
- 15. SCC Land Use Database
- 16. Santa Clara County Heritage Resource (including Trees) Inventory [computer database]

17. GIS Database

- a. SCC General Plan Land Use, and Zoning
- b. USFWS Critical Habitat & Riparian Habitat
- c. Geologic Hazards
- d. Archaeological Resources
- e. Water Resources
- Viewshed and Scenic Roads f
- g. Fire Hazard
- h. Parks, Public Open Space, and Trails
- i. Heritage Resources - Trees
- Topography, Contours, Average Slope i.
- k. Soils
- I. HCP Data (habitat models, land use coverage etc)
- m. Air photos
- n. USGS Topographic
- o. Dept. of Fish & Game, Natural Diversity Data
- p. FEMA Flood Zones
- q. Williamson Act
- r. Farmland monitoring program
- s. Traffic Analysis Zones
- t. Base Map Overlays & Textual Reports (GIS)

18. Paper Maps

- a. SCC Zoningb. Barclay's Santa Clara County Locaide Street Atlas
- Color Air Photos (MPSI) C.
- d. Santa Clara Valley Water District Maps of Flood Control Facilities & Limits of 1% Flooding
- e. Soils Overlay Air Photos
- f. "Future Width Line" map set

19. 2023 CEQA Statute Guidelines [Current Edition] https://www.califaep.org/docs/CEQA Handbook 2023 final.pdf

Area Specific: San Martin, Stanford, and Other Areas

San Martin

20a. San Martin Integrated Design Guidelines https://www.sccgov.org/sites/dpd/DocsForms/Documents/SanMartin_DesignGuidelines.pdf

20b.San Martin Water Quality Study

20c.Memorandum of Understanding (MOU) between Santa Clara County & Santa Clara Valley Water District

Stanford

- 21a. Stanford University General Use Permit (GUP), Community Plan (CP), Mitigation and Monitoring Reporting Program (MMRP) and Environmental Impact Report (EIR) https://www.sccgov.org/sites/dpd/Programs/Stanford/Pages/Docs.aspx
- 21b. Stanford Protocol and Land Use Policy Agreement https://www.sccgov.org/sites/dpd/Programs/Stanford/Pages/Docs.aspx

Other Areas

22a. South County Airport Comprehensive Land Use Plan and Palo Alto Airport Comprehensive Land Use Plan [November 19, 2008]

22b.Los Gatos Hillsides Specific Area Plan https://www.sccgov.org/sites/dpd/DocsForms/Documents/GP_Book_B.pdf

22c.County Lexington Basin Ordinance Relating to Sewage Disposal

22d. User Manual Guidelines & Standards for Land Uses Near Streams: A Manual of Tools, Standards and Procedures to Protect Streams and Streamside Resources in Santa Clara County by Valley Water Resources Protection Collaborative, August 2005 – Revised July 2006.

https://www.valleywater.org/contractors/doing-businesses-with-the-district/permits-for-working-on-district-land-oreasement/guidelines-and-standards-for-land-use-near-streams

22e. Guidelines and Standards for Land Use Near Streams: Streamside Review Area – Summary prepared by Santa Clara County Planning Office, September 2007.

22f. Monterey Highway Use Permit Area

https://www.sccgov.org/sites/dpd/DocsForms/Documents/SanMartin GeneralPlanInformation.pdf

<u>Soils</u>

23.USDA, SCS, "Soils of Santa Clara County

24.USDA, SCS, "Soil Survey of Eastern Santa Clara County"

Agricultural Resources/Open Space

- 25. Right to Farm Ordinance
- 26. State Dept. of Conservation, "CA Agricultural Land Evaluation and Site Assessment Model" https://www.conservation.ca.gov/dlrp/Documents/TOC%20and%20Intro.pdf
- 27. Open Space Preservation, Report of the Preservation 2020 Task Force, April 1987 [Chapter IV]
- 28. Williamson Act Ordinance and Guidelines (current version) https://www.sccgov.org/sites/dpd/Programs/WA/Pages/WA.aspx

Air Quality

- 29. BAAQMD Clean Air Plan <u>http://www.baaqmd.gov/~/media/files/planning-and-research/plans/2017-clean-air-plan/attachment-a_-proposed-final-cap-vol-1-pdf.pdf?la=en</u>
- 30. BAAQMD CEQA Air Quality Guidelines (2022)https://www.baaqmd.gov/plans-and-climate/california-environmental-quality-act-ceqa/updated-ceqa-guidelines
- 31. BAAQMD Annual Summary of Contaminant Excesses & BAAQMD, "Air Quality & Urban Development -Guidelines for Assessing Impacts of Projects & Plans" [current version]

Biological Resources/ Water Quality & Hydrological Resources/ Utilities & Service Systems"

- 32. Site-Specific Biological Report
- 33. Santa Clara County Tree Preservation Ordinance https://www.sccgov.org/sites/dpd/DocsForms/Documents/Tree Ordinance.pdf

Section C16, Santa Clara County Guide to Evaluating Oak Woodlands Impacts https://www.sccgov.org/sites/dpd/DocsForms/Documents/Oakwoodlands_Guide.pdf

Santa Clara County Guidelines for Tree Protection and Preservation for Land Use Applications <u>https://www.sccgov.org/sites/dpd/DocsForms/Documents/Brochure_TreePreservation.pdf</u>

34. Clean Water Act, Section 404 https://www.epa.gov/cwa-404/permit-program-under-cwa-section-404

- 35. Santa Clara Valley Water District GIS Data: <u>https://www.valleywater.org/learning-center/watersheds-of-santa-</u> <u>clara-valley</u>
- 36. CA Regional Water Quality Control Board, Water Quality Control Plan, San Francisco Bay Region [1995]
- 37. Santa Clara Valley Water District, Private Well Water Testing Program [12-98]
- 38. SCC Nonpoint Source Pollution Control Program, Urban Runoff Management Plan [1997]
- 39. County Environmental Health / Septic Tank Sewage Disposal System Bulletin "A"
- 40. County Environmental Health Department Tests and Reports

Archaeological Resources

- 41. Northwest Information Center, Sonoma State University
- 42. Site Specific Archaeological Reconnaissance Report

Geological Resources

- 43. Site Specific Geologic Report
- 44. State Division of Mines and Geology, Special Report #42
- 45. State Division of Mines and Geology, Special Report #146

Hazards & Hazardous Materials

- 47. Section 21151.4 of California Public Resources Code
- 48. State Department of Toxic Substances, Hazardous Waste and Substances Sites List
- 49. County Office of Emergency Services Emergency Response Plan [1994 version]

<u>Noise</u>

50. County Noise Ordinance https://www.sccgov.org/sites/cpd/programs/NP/Documents/NP_Noise_Ordinance.pdf

Transportation/Traffic

- 51. Official County Road Book
- 52. Site-specific Traffic Impact Analysis Report

Tribal Cultural Resources

53. Office of Planning and Research. 2017. Technical Advisory: AB 52 and Tribal Cultural Resources in CEQA

<u>Wildfire</u>

54. Office of Planning and Research. 2020. Fire Hazard Planning Technical Advisory

*Items listed in bold are the most important sources and should be referred to during the first review of the project, when they are available. The planner should refer to the other sources for a particular environmental factor if the former indicates a potential environmental impact